ARTICLE 2 – ZONES, ALLOWED <u>USES OF LAND</u>, <u>USES</u>, AND ZONING STANDARDS

CHAPTER 17.20 17.20.010 17.20.020 17.20.030 17.20.040 17.20.050	PurposeContents of Chapter General Requirements for Development and New Land UseUses Allowable Uses of Land UseUses and Planning Permit Requirements Exemptions from Planning Permit Requirements Temporary Uses	
CHAPTER 17.21 17.21.010	- AGRICULTURAL, RURAL LANDS, AND RESOURCES ZONES Purpose and Intent Zones Established; Applicability	
17.21.010	r urpose and intentzones Established, Applicability	
17.21.020	Matrix of Permitted Allowed Uses	
17.21.030	Agricultural, Rural Lands, and Resource Zone Development Standards	
Силотер 17 22	– Commercial Zones	
17.22.010	Purpose and IntentZones Established; Applicability	1
17.22.020	Matrix of Permitted Allowed Uses	
17.22.030	Commercial Zone Development Standards	•
CHAPTER 17.23 17.23.010 17.23.020	- Industrial and Research and Development Zones Purpose and Intent Zones Established; Applicability Matrix of Permitted Allowed Uses	
17.23.030	Development Standards	I
17.23.040	Design Standards	
CHAPTER 17.24	- RESIDENTIAL ZONES	
17.24.010	Purpose and IntentZones Established; Applicability	
17.24.020	Matrix of Permitted Allowed Uses	
17.24.030	Residential Zone Development Standards	
CHAPTER 17.25	– SPECIAL PURPOSE ZONES	
17.25.010	PurposeZones Established; Applicability	
17.25.020	Matrix of Permitted Allowed Uses	
17.25.030	Special Purpose Zone Development Standards	
<u>Chapter 17.26</u>	– MEYERS COMMUNITY PLAN (MCP) ZONE	

17.26.010

17.26.020

PurposeZone Established

Applicability

	17.26.030	Zone Designations
	17.26.040	Uses Permitted Allowed by Right or by Conditional Use Permit
	17.26.050	Matrix of Permitted Allowed Uses
•	17.26.060	Development standards

CHAPTER 17.27 – COMBINING ZONES

CHAITER ITE	COMBINING ZONES
17.27.010	Purpose, Intent, and Combining Zones Established; Applicability
17.27.020	Airport Safety (-AA)
17.27.030	Avalanche Hazard (-AV)
17.27.040	Dam Failure Inundation (-DFI)
17.27.050	Design Review-Community (-DC)
17.27.060	Design Review-Historic (-DH)
17.27.070	Design Review-Scenic Corridor (-DS)
17.27.080	Ecological Preserve (-EP)Reserved
17.27.090	Mobile/Manufactured Home Parks (-MP)
17.27.100	Airport Noise Contour (-NC)
17.27.110	Platted Lands (-PL)Reserved
17.27.120	Tahoe Basin (-T)

CHAPTER 17.28 – PLANNED DEVELOPMENT (-PD) COMBINING ZONE

	17.28.010	Purpose and IntentPlanned Development Combining Zone Established
	17.28.020	Applicability
	17.28.030	Combination with Other Zones
	17.28.040	Zone Change and Development Plan Requirements
	17.28.050	Residential Development Requirements
	17.28.060	Residential Density Bonuses for On Site On-site Open Space Dedication
•	17.28.070	Condominium Conversions

CHAPTER 17.29 – MINERAL RESOURCE (-MR) COMBINING ZONE, EXPLORATION, MINING,

RECLAMATION, AND PROTECTION

I	17.29.010	Purpose and IntentMineral Resource (-MR) Combining Zone Established
	17.29.020	General Requirements Definitions
	17.29.030	Mineral Exploration Applicability
	17.29.040	Mining and Reclamation Exemptions
	17.29.050	Standards for Reclamation General Requirements
	17.29.080	Development Standards Measure A Initiative Ordinance
	17.29.090	Other Requirements Mining and Reclamation
	17.29.100	Standards for Reclamation
	17.29.110	Interim Management Plans
	17.29.120	Annual Report Requirements

CHAPTER 17.20 – DEVELOPMENT AND LAND USE APPROVAL REQUIREMENTS

Sections:

17.20.010	Purpose Contents of Chapter
17.20.020	General Requirements for Development and New Land Use Uses
17.20.030	Allowable Land Use Uses and Planning Permit Requirements
17.20.040	Exemptions from Planning Permit Requirements
17.20.050	Temporary Uses

17.20.010 **Purpose**Contents of Chapter

This Chapter <u>describes</u> the County's requirements for the approval of proposed development and new <u>land useuses</u>. <u>The Development Standards and permit requirements</u> established by this Ordinance for specific <u>land useuse</u>uses are in Chapters 17.21 through 17.26.

17.20.020 General Requirements for Development and New Land UseUses

Each <u>land useuseuse</u> and/or structure shall be established, constructed, reconstructed, altered, moved or replaced in compliance with the following requirements.

- **A. Allowable Use.** Only a <u>land useuseuse</u> allowed by this Ordinance in the zone applied to the site shall be established. The basis for determining whether a use is allowable is described in Section 17.20.030 (Allowable <u>Land UseUseUsess</u> and Planning Permit Requirements).
- **B. Permit and Approval Requirements.** Any planning permit or other approval required by Section 17.20.030 (Allowable <u>Land UseUse</u>s and Planning Permit Requirements) shall be obtained before the issuance of any required grading, building, or other construction permit, and before the proposed use is constructed, otherwise established or put into operation, unless the proposed use is listed in Section 17.20.040 (Exemptions from Planning Permit Requirements).
- C. Development Standards, Conditions of Approval. Each land useuseuse and structure shall comply with the development standards of this Chapter, applicable standards and requirements in Articles 3 (Site Planning and Project Design Standards) and 4 (Specific Use Regulations), applicable site or design requirements identified in other Board adopted manuals, and/or any applicable conditions imposed by a previously granted planning permit.
- **D.** Legal Lot. The site of a proposed development or new land use use shall be on a legal lot, as defined in Article 8 (Glossary). that was legally created in compliance with the Subdivision Map Act and the County Subdivision Ordinance, or that has been certified

as legal by a Certificate of Compliance issued by the County in compliance with Chapter 16.76.

17.20.030 Allowable Land UseUses and Planning Permit Requirements

A. Allowable Land UseUses. The uses allowed by this Ordinance in each zone are listed in Chapters 17.21 through 17.25, together with the type of planning permit required for each use. Each land useuseuse type listed in the tables is defined in Article 8 (Glossary). Chapter 17.26 regarding the Meyers Community Plan has different use type provisions and definitions relies on theas set forth in the TRPA Code of Regulations for definitions.

1. Establishment of an Allowable Use.

- a. Any <u>use type land useuse(s)</u> identified by Chapters 17.21 through 17.26 as being allowable within a specific zone may be established on any lot within that zone, subject to the planning permit requirements of Subsection B below, and compliance with all applicable requirements of this Ordinance.
- b. Where a single lot is proposed for concurrent development of two or more land useuses listed in the tables, the overall project shall be subject to the permit level required for each individual use under Subsection B. Consolidation of multiple permits into the one permit application may be allowed, subject to Director approval.

2. Use Not Listed.

- a. A <u>land useuse</u> that is not listed in Chapters 17.21 through 17.26, and is determined by the Director to not be included in Article 8 (Glossary) under the definition of a listed <u>land useuse</u>, is not allowed within the County, except as otherwise provided in Subsection A.3 below, or Section 17.20.040 (Exemptions from Planning Permit Requirements).
- b. A <u>land useuse</u> that is not listed in the tables within a particular zone is not allowed within that zone, except as otherwise provided Subsection A.3 below, or Section 17.20.040.
- 3. Similar and Compatible Uses May Be Allowed. The Director may determine that a proposed A use not listed in this Article is allowable where the Director or other approval authority makes the following findings: as follows:
 - **a.** Required Findings: Similar and Compatible Use. The Director may determine that aA proposed use not listed in this Article is similar to and compatible with a listed use and may shall be allowed after where the Director or other approval authority makes making all of the following findings: with the determination:

Pay 10/1/2012

- (1) The characteristics of, and activities associated with the use are similar to one or more of the listed uses, and will not involve a greater intensity than the uses listed in the zone;
- (2) The use will be consistent with the purposes of the applicable zone:
- (3) The use will be consistent with the General Plan and any applicable specific plan; and
- (4) The use will be compatible with the other uses allowed in the zone.; and
- (5) The use is not listed as allowable in another zone.

A determination that a use qualifies as a similar and compatible use and the findings supporting the determination shall be in writing. <u>The Zoning Ordinance shall be periodically amended to incorporate those useszones</u> not listed in this Article which are found to be similar and compatible.

- **b. Applicable Standards and Permit Requirements.** When the Director determines that a proposed but unlisted use is similar and compatible to a listed use, the proposed use will be treated in the same manner as the listed use in determining where it is allowed, what permits are required, and what other standards and requirements of this Ordinance apply.
- **c. Referral for Determination.** The Director may refer the question of whether a proposed use qualifies as a similar and compatible use directly to the Commission for a determination at a public meeting.
- **d. Appeal.** A determination of similar and compatible use may be appealed in compliance with Section 17.52.090 (Appeals).
- **B.** Planning Permit Requirements. Chapters 17.21 through 17.25 provide for land useuseuses that are:
 - 1. PermittedAllowed by right subject to compliance with all applicable provisions of this Ordinance. Uses permittedallowed by right are exempt from planning permit requirements. These are shown as "P" in the matrices;
 - 2. <u>PermittedAllowed</u> subject to approval of an Administrative Permit (Section 17.52.010), shown as "A" in the matrices;
 - 3. Permitted Allowed subject to approval of a Temporary Use Permit (Section 17.52.060), shown as "TUP" in the matrices;
 - <u>Permitted Allowed</u> subject to the approval of a Use Permit (Section 17.52.020), and shown as "CUP" or "MUP" in the matrices;
 - 35. Not allowed in particular zones, shown as "—" in the matrices.

- 46. Where additional provisions are contained in Article 4 (Specific Use Regulations) that address the "by right" or permit requirements, the matrix will cross reference the applicable section.
- **C. Meyers Community Plan Requirements.** Chapter 17.26 provides for land use<u>useuses</u> within the Meyers Community Plan and follows the unique permit requirements of 17.26.030 instead of 17.20.030.B.
- **D.** Multiple Permits May Be Required. A land useuseuse authorized through the approval of an Administrative Permit, Temporary Use Permit, or Conditional/Minor Use Permit may also require a Design Review Permit, building permit, and/or other permit(s) required by the County Code.

17.20.040 Exemptions from Planning Permit Requirements

- **A. General Requirements for Exemption.** The <u>land useuseuses</u>s, structures, and activities identified by Subsection B below are <u>allowed in any zone district and are</u> exempt from the planning permit requirements of this Ordinance <u>only</u> when:
 - 1. The use, activity or structure is established and operated in compliance with the setback requirements, height limits, and all other applicable standards of this Article (Zones, Allowed Land UseUseUses and Zoning Standards), and Articles 3 (Site Planning and Project Design Standards), 4 (Standards for Specific Land UseUseUses) and, where applicable, Chapter 17.61 (Nonconforming Uses, Structures, and Lots); and
 - 2. Any permit or approval required by regulations other than this Ordinance is obtained (for example, a Building Permit).
- **B.** Exempt Activities and Land Use<u>Use</u>Uses. The following are exempt from the planning permit requirements of this Ordinance when in compliance with Subsection A above.
 - 1. Permitted Allowed Uses. Uses identified in Chapters 17.21 through 17.25, inclusive, as permitted allowed by right, shown as "P" in the matrices.

 Permitted Allowed Uses include Accessory Structures and Uses, as defined in Chapter 17.40.030.
 - 2. Agricultural Buildings exempt under Article 15.16.060 of the County Ordinance Code.
 - **123. Decks, Paths and Driveways.** Decks, platforms, on siteon-site paths, and driveways. that are not required to have Aa building permit or grading permit may be required.

- **24.3. Fences and Walls.** Subject to Section 17.30.050 (Fences, Walls, and Retaining Walls).
- **345. Interior Remodeling.** Interior alterations that do not increase the gross floor area of the structure or change the permitted Allowed use of the structure.
- 4<u>56</u>. Repairs and Maintenance.
 - **a. Single-unit Residential Dwellings.** Ordinary repairs to and maintenance of single-unit dwellings.
 - **Multi-unit Residential Dwellings, and Non-residential Structures.**Ordinary repairs to, and maintenance of multi-unit residential and non-residential structures, if:
 - (1) The work does not change the approved <u>land useuse</u> of the site or structure; or add to, enlarge, or expand the <u>land useuse</u> and/or structure; and
 - (2) Any exterior repairs employ the same materials and design as the original construction.
- **567. Small, Portable, Residential Accessory Structures.** A single portable structure per lot or unit, including pre-manufactured storage sheds or other small structures in residential zones that are exempt from building permit requirements in compliance with the County Code and the building code. Additional structures may be approved in compliance with Section 17.40.030 (Accessory Structures and Uses), where allowed by the applicable zone.
- **678. Solar Collectors.** The addition of sSolar collectors accessory to a building attached to the roof or side of a building provided that the collectors comply with applicable height limit requirements.
- **789. Spas, Hot Tubs, and Fish Ponds.** Portable spas, hot tubs, and constructed fish ponds, and similar equipment and structures that <u>do not</u>:
 - a. Do not eExceed 120 square feet in total area including equipment;
 - b. Contain more than 2,000 gallons of water; or
 - c. Exceed three feet in depth.
- **8910. Utilities.** The erection, construction, alteration, or maintenance by a public utility or public agency of utilities intended to service existing or nearby approved developments shall be permittedallowed in any zone. These include: water; gas; electric; supply or wastewater disposal systems; including wires, mains, drains, sewers, pipes, conduits, cables, fire-alarm boxes, police call boxes, traffic signals, hydrants, etc., but not including new transmission lines and structures. Satellite and wireless communications antennas are not exempt, and are instead subject to Chapter 17.40.130 (Communication Facilities).

- 1011. Satellite Dish, Radio and Television Antennas. Non-commercial, receiveonly antennas for the sole use of the occupants of a structure provided that these antennas are not located within the front setback or street side setback on a corner lot:
 - a. A ground or structure-mounted, radio or satellite dish antenna that does not project above the roof ridge line and does not have a diameter greater than one meter (39 inches); and
 - b. Roof-mounted radio or television aerials not exceeding 75 feet in overall height.

17.20.050 Temporary Uses

Requirements for establishing a temporary use (for example, a construction yard, seasonal sales lot, special event, temporary office trailer, etc.) are in Section 17.52.060 (Temporary Use Permit).

CHAPTER 17.21 – AGRICULTURAL, RURAL LANDS, AND RESOURCE ZONES

Sections:

17.21.010 Purpose and IntentZones Established; Applicability
 17.21.020 Matrix of Permitted Allowed Uses
 17.21.030 Development Standards

17.21.010 Matrix of Allowed Uses

A. Purpose and IntentZones Established; Applicability.

- A <u>A number of The purpose of the agricultural</u>, rural <u>lands</u> and resource zones is to achieve the following: are established in this Ordinance to implement the <u>land useuses</u> described in the General Plan, and to provide for, promote and regulate the range of uses applicable to those lands.
- 1. To identify, conserve and protect important agricultural lands and those lands having suitable space and natural conditions for horticulture, animal husbandry, and other agricultural uses, as well as those lands containing timber and other natural resources.
- 2. To promote and encourage agriculture and timber harvesting uses, and to increase their economic viability by providing opportunities for sale, packaging, processing, and other related activities.
- 3. To protect agriculture, grazing, timber harvesting, or other resource based uses from the encroachment of unrelated and incompatible uses in order to provide a healthy, stable, and competitive environment necessary to sustain them.
- 4. To protect the viability of the rural lands by providing economic opportunities that support and complement the rural lifestyle and promote tourism based on the historical, cultural, agricultural, and natural scenic resources of the county.
- B. This Chapter lists the uses that may be allowed within an agricultural, rural land and a resource zone established by Section 17.0212.10 (Zoning Map and Zones), determines the type of planning permit/approval required for each use, and provides basic standards for site layout and building size.
- C. The purpose of the individual agricultural and resource zones and the manner in which the individual agricultural, rural lands and resource zones they are applied is as follows:
 - 1. Planned Agricultural (PA). The PA, Planned Agricultural Zone, is intended to regulate and promoteapplies to the development of agricultural enterprises and land useuseuses whether encumbered by a farmland conservation contract or not. This zone shall be utilized to identify those lands most capable of supporting horticulture, aquaculture, ranching, and grazing, based on existing land useuse, soil type, water availability, topography, and similar factors. Agricultural enterprise is intended to be the primary use of these lands, but compatible commercial uses, as listed in Table 17.21.020 below, may also be

permitted<u>allowed</u> in compliance with the provisions of this Chapter. Minimum lot size designators shall be applied to this zone based on commodity type, soil type, surrounding <u>land useuse patternuses</u>, and other appropriate factors. The designator shall represent the number of acres and shall be in the following increments: 10, 20, 40, 80, and 160.

- **2. Limited Agricultural (LA).** The LA, Limited Agricultural Zone, is intended to identify, regulate, and promote applies to the development of agricultural enterprises and land useuseuses, whether encumbered by a farmland conservation contract or not. This zone shall be utilized to identify those lands most capable of supporting horticulture, aquaculture, ranching, and grazing, based on existing land useuse, soil type, water availability, topography, and similar factors. The LA zone is distinguished from the PA zone in that it provides limited opportunities for ranch marketing and commercial winery uses, and shall generally be applied where those more intensive commercial uses may be undesirable. Minimum lot size designators shall be applied to this zone based on commodity type, soil type, surrounding land useuse patternuses, and other appropriate factors. The designator shall represent the number of acres and shall be in the following increments: 10, 20, 40, 80, and 160.
- **3. Agricultural Grazing (AG).** The AG, Agricultural Grazing Zone, is <u>intended</u> to identify and protectapplied to lands suitable for grazing whether encumbered by a farmland conservation contract or not. This zone shall be utilized to identify those lands that are being used for grazing and/or that have the potential for commercially viable grazing operations, based on existing <u>land useuse</u>, soil type, water availability, topography, and similar factors. Grazing and other agricultural activities are intended to be the primary use of these lands, but other compatible commercial uses may also be <u>permitted allowed in compliance</u> with the provisions of this Chapter. Minimum lot size designators shall be applied to this zone based on <u>land useuse</u> designation and other appropriate factors. The minimum lot size designator shall be in the following increments: 40 and 160 acres.
- **4. Timber Production (TPZ).** The TPZ, Timber Production Zone, is intendedapplied to identify and regulate lands subject to the Forest Taxation Reform Act of 1976. (California Government Code Section 51110, et seq.). Criteria for establishing a TPZ is located in Section 17.40.350 (Timber Production Zone: Criteria, Regulations, and Zone Change Requirements).
- 5. Forest Resource (FR). The FR, Forest Resource Zone, is intended to identify and protectapplied to lands containing valuable timber or having the potential for timber production, but that are not subject to TPZ zoning requirements in compliance with Section 17.40.350.H (Forest Resource Zone Criteria). The purpose of this zone is to encourage timber production and associated activities, and to limit noncompatible uses from restricting such activities. Minimum lot size designators shall be applied to this zone based on elevation and other appropriate factors. The minimum lot size designator shall be in the following increments: 40, 80, and 160 acres.

6. Rural Lands (RL). The RL, Rural Lands Zone, is intended to identify those lands that are suitable for limited residential development based on topography, access, groundwater or septic capability, and other infrastructural requirements. This zone is intended to recognize that may be applied where resource-based industries in the vicinity may impact residential uses. Commercial support activities that are compatible with the available infrastructure may be allowed within this zone to serve the surrounding rural and agricultural communities. Although agricultural uses are allowed, these lands generally do not support exclusive agricultural use. This zone is applied to those lands to allow uses which supplement the agricultural use. For special setback purposes, the RL zone is not considered to be an agricultural or timber zone. Minimum lot size designators shall be applied to this zone based on the constraints of the site, surrounding land useuse patternuses, and other appropriate factors. designator shall represent the minimum number of acres and shall be in the following increments: $\frac{*}{10}$, 20, 40, 80, and 160.

17.21.020 Matrix of Permitted Allowed Uses

Uses are <u>permitted allowed</u> in the following zones subject to the requirements of this Title as designated in Table 17.21.020 below:

Table 17.21.020 Agricultural, Rural Lands and Resource Zone Districts Use Matrix

LA: Limited Agricultural PA: Planned Agricultural AG: Agricultural Grazing RL: Rural Lands FR: Forest Resource TPZ: Timber Production Zone	P Permitted Allowed use (Article 4) A Administrative permit required (17.52.010) TUP Temporary use permit required (17.52.0760) CUP Conditional use permit required/ MUP Minor use permit required (17.52.020) TMA Temporary mobile home permit (17.52.0650) Use not allowed in zone						
USE TYPE	LA	PA	AG	RL	FR	TPZ	Specific Use Reg.
Agricultural							
Animal Raising and Keeping	P	P	P	P	P	P	17.40.080
Barn; Stable, private; Storage structure	P	P	P	P	P	<u>P</u> —	17.40.030
Cropland Production	P	P	P	P	P	_	
<u>Dairy</u>	<u>P</u>	<u>P</u>	<u>P</u>	<u>P</u>	<u>P</u>	=	
Grazing	P	P	P	P	Р	P	
Livestock, high density	CUP	CUP	CUP	— <u>CUP</u>	_	_	
Nursery, plants: Production and Wholesale	P	P	P	P	A/CUP ¹	A/CUP ¹	

^{*}Optional analysis to allow for 10 acre minimum lot size in Rural Lands (RL) Zone.

Article 2

Rev. 10/1/12

LA: Limited Agricultural PA: Planned Agricultural AG: Agricultural Grazing RL: Rural Lands FR: Forest Resource TPZ: Timber Production Zone	P Permitted Allowed use(Article 4) A Administrative permit required (17.52.010) TUP Temporary use permit required (17.52.0760) CUP Conditional use permit required/ MUP Minor use permit required (17.52.020) TMA Temporary mobile home permit (17.52.0650) Use not allowed in zone						
USE TYPE	LA	PA	AG	RL	FR	TPZ	Specific Use Reg.
Restocking; Plant Material	<u>P</u>	<u>P</u>	<u>P</u>	<u>P</u>	<u>P</u>	<u>P</u>	
Orchards and Vineyards	P	P	P	P	P	_	
Processing, on siteon-site products	P	P	P	CUP	CUP	CUP	
Produce Sales: Sale of produce grown on siteon-site	P/MUP	P /MUP	P /MUP	P /MUP	P /MUP	_	17.40.240
Sale of produce grown off site off-site	<u>MUP</u>	<u>MUP</u>	MUP	MUP	<u>MUP</u>	=	17.40.240
Timber	P	P	P	P ¹	$P^{\underline{1}}$	P ¹	17.40.350
Agricultural Support Services						•	
Agricultural Processing Packing and Storage of on and off site offsite products	<u>P</u>	<u>P</u>	<u>P</u>	<u>P</u>	<u>P</u>	<u>P</u>	
Slaughterhoue or Rendering Plant	=	<u>CUP</u>	<u>CUP</u>	=	=	=	
Value-added processing	<u>P</u>	<u>P</u>	<u>P</u>	<u>P</u>	<u>P</u>	=	
Custom Farm Services	<u>CUP</u>	<u>CUP</u>	<u>CUP</u>	<u>CUP</u>	<u>CUP</u>	=	
Domestic Farm Animal Sales	<u>CUP</u>	<u>CUP</u>	<u>CUP</u>	<u>CUP</u>	<u>CUP</u>	=	
Farm Machinery & Equipment Maintenance, Repair and Sale	<u>CUP</u>	<u>CUP</u>	CUP	CUP	<u>CUP</u>	=	
Feed and Farm Supply Stores	<u>CUP</u>	<u>CUP</u>	<u>CUP</u>	<u>CUP</u>	<u>CUP</u>	=	
Nursery, Plant Production Plus	<u>CUP</u>	<u>CUP</u>	<u>CUP</u>	<u>CUP</u>	<u>CUP</u>	=	
Ranch Marketing		See Table 1	7.40.260.1 (R	anch Marketi	ng Use Matri	<u>x)</u>	
Wholesale storage and distribution (Agricultural Products)	<u>CUP</u>	<u>CUP</u>	<u>CUP</u>	<u>CUP</u>	<u>CUP</u>	=	
Wineries		See Tab	ole 17.40.400.	1 (Wineries U	se Matrix)	•	
Residential							
Child Day Care Home: Small family day care home	Р	P	P	P	P	_	17.40.110
Large family day care home	CUP	A	A	A	A		
Community Care Facility: Small (serving 6 or fewer)	_	_	_	P	_	_	
Large (serving 7 or more)	_			CUP			
Dwelling: Single-unit, detached	P	P	Р	P	P	CUP	17.40.350

LA: Limited Agricultural PA: Planned Agricultural AG: Agricultural Grazing RL: Rural Lands FR: Forest Resource TPZ: Timber Production Zone	P Permitted Allowed use(Article 4) A Administrative permit required (17.52.010) TUP Temporary use permit required (17.52.0760) CUP Conditional use permit required/ MUP Minor use permit required (17.52.020) TMA Temporary mobile home permit (17.52.0650) — Use not allowed in zone						
USE TYPE	LA	PA	AG	RL	FR	TPZ	Specific Use Reg.
Temporary during construction	P	P	P	P	P	— <u>TUP</u>	17.40.190
Employee Housing: Agricultural 6 or fewer employees	P /A/ CUP	P /A/ CUP	P /A/ CUP	P /A/ CUP	P /A/ CUP	_	17.40.120
Agricultural up to 36 beds or 12 units in compliance with standards	<u>A</u>	<u>A</u>	<u>A</u>	<u>A</u>	<u>A</u>	=	17.40.120
Agricultural Not in compliance with standards	<u>CUP</u>	<u>CUP</u>	<u>CUP</u>	<u>CUP</u>	<u>CUP</u>	=	17.40.120
Construction	_	_	A <u>TUP</u>	A TUP	<u>ATUP</u>	_	17.40.190
Seasonal Worker	—	_	P/ A /CUP	P/ A /CUP	P/ A /CUP	<u> </u>	17.40.120
Seasonal Workers not in compliance with standards	=	=	CUP	CUP	<u>CUP</u>	_	17.40.120
Guest House	P	P	P	P	P	_	17.40.150
Hardship Mobile Home	TMA	TMA	TMA	TMA	TMA	_	17.40.190
Kennel, private ²	P /CUP	P /CUP	P /CUP	P /CUP	P /CUP	_	17.40.080
Room Rental: One bedroom, only	P	P	P	P	Р		
Secondary Dwelling	P	P	P	P	P		17.40.060, 17.40.300
Commercial							
Agricultural Support Services	CUP	CUP	CUP	CUP	CUP	_	
Animal Sales and Service							I
Animal Supplies	<u>CUP</u>	<u>CUP</u>	CUP	CUP	=	=	I
Kennel, commercial	<u>CUP</u>	<u>CUP</u>	CUP	CUP	CUP		
Animal Sales and Service:Veterinary Clinic	_	CUP	CUP	CUP	CUP	_	17.40.070
Veterinary, Large Animal	<u>CUP</u>	<u>CUP</u>	<u>CUP</u>	CUP	<u>CUP</u>	=	
Breweries, Micro	<u>CUP</u>	CUP	CUP	<u>CUP</u>	<u>CUP</u>		
Contractor's Office: Off-site	— <u>TUP</u>	— <u>TUP</u>	— <u>TUP</u>	TUP	TUP	_	17.40.190
Commercial Kitchen	<u>CUP</u>	<u>CUP</u>	<u>CUP</u>	<u>CUP</u>	<u>CUP</u>		
Dining Facilities	CUP	<u>CUP</u>	<u>CUP</u>	<u>CUP</u>	CUP	Ш	<u> </u>
Distillery	<u>CUP</u>	CUP	CUP	<u>CUP</u>	<u>CUP</u>		

Article 2

Rev. 10/1/12

LA: Limited Agricultural PA: Planned Agricultural AG: Agricultural Grazing RL: Rural Lands FR: Forest Resource TPZ: Timber Production Zone	P Permitted Allowed use(Article 4) A Administrative permit required (17.52.010) TUP Temporary use permit required (17.52.0760) CUP Conditional use permit required/ MUP Minor use permit required (17.52.020) TMA Temporary mobile home permit (17.52.0650) Use not allowed in zone							
USE TYPE	LA	PA	AG	RL	FR	TPZ	Specific Use Reg.	
Home Occupation		See Table	e 17.40.160.2	(Use Matrix)		_	17.40.160	
Kennel, commercial	_	_	CUP	CUP	CUP		17.40.070	
Lodging Facilities: <u>Agriculture Lodging Agricultural</u> <u>Homestay</u>			See Table	17.40.170.1				
Bed and Breakfast Inn	CUP	CUP	CUP	CUP	CUP	_	17.40.170	
Health Resort and Retreat Center	_	CUP	CUP	CUP	CUP	— <u>CUP</u>		
Vacation Home Rental	A	A	A	A	A	_	17.40.370	
Nursery, <u>pPlants: Commercial Retail</u>	— <u>CUP</u>	— <u>MUP</u>	— <u>MUP</u>	CUP	— <u>CUP</u>	_	17.40.220	
Outdoor Retail Sales: Garage Sales	Р	Р	P	P	Р	_	17.40.220	
Temporary Outdoor	A/T <u>UP</u>	A/T <u>UP³</u>	A/T <u>UP³</u>	A/T <u>UP³</u>	_	_		
<u>Permanent</u>	<u>CUP</u>	<u>CUP</u>	<u>CUP</u>	<u>CUP</u>	<u>CUP</u>	<u>CUP</u>		
Ranch Marketing							17.40.260	
Wineries							17.40.400	
Industrial								
<u>General</u>	=	=	=	=	<u>CUP</u>	<u>CUP</u>		
Mineral Exploration, and Mining		See 7	Table 17.29.0	70.1 in Chapte	er 17.29		Chapter 17.29	
Slaughterhouse	_	CUP	CUP	_	_	_		
Storage Yard: Equipment and Material Permanent	<u>—Р</u>	— <u>P</u>	— <u>P</u>	— <u>P</u>	— <u>P</u>	P / CUP	17.40.320 <u>.C</u>	
Temporary	T <u>UP</u>	T <u>UP</u>	T <u>UP</u>	T <u>UP</u>	T <u>UP</u>	T <u>UP</u>		
Recreation and Open Space								
Campground	CUP	CUP	CUP	CUP	CUP	— <u>CUP</u>	17.40.100	
Camping, Temporary		_		_	<u>P</u>	₽		
Golf Course	_	_	_	CUP	_	_		
Hiking and Equestrian Trail	P	P	P	P	P	P		
Hunting/Fishing Club, or Farm, or Facility	CUPA	CUPP	CUP P	CUP P	CUPP	CUPP	17.40.210.D	

LA: Limited Agricultural PA: Planned Agricultural AG: Agricultural Grazing RL: Rural Lands FR: Forest Resource TPZ: Timber Production Zone	P Permitted Allowed use(Article 4) A Administrative permit required (17.52.010) TUP Temporary use permit required (17.52.0760) CUP Conditional use permit required/ MUP Minor use permit required (17.52.020) TMA Temporary mobile home permit (17.52.0650) Use not allowed in zone						
USE TYPE	LA	PA	AG	RL	FR	TPZ	Specific Use Reg.
Hunting/Fishing Club or Farm Facility	CUP	CUP	CUP	CUP	CUP	CUP	17.40 <u>.170</u> . <u>B</u>
Marina: Non-motorized Craft		CUP	CUP	CUP	CUP	— <u>CUP</u>	
Off-Highway Vehicle Recreation Area		_		_	CUP	— <u>CUP</u>	
Park, day use	_	_	_	CUP	CUP	=	17.40.210
Picnic Area	CUPP	P	P	P	P	P	17.40.210
Resource Protection and Restoration	P	P	P	P	P	P	
Ski Area	_	_	_	CUP	CUP	— <u>CUP</u>	17.40.210
Snow Play Area	_	_	_	CUP	CUP	— <u>CUP</u>	17.40.210
Special Events, temporary	T <u>UP</u>	T <u>UP</u>	T <u>UO</u>	T <u>UP</u>	T <u>UP</u>	— <u>TUP</u>	I
Stable, commercial	— <u>CUP</u>	— <u>CUP</u>	<u>CUP</u>	CUP	CUP	— <u>CUP</u>	17.40.210
Trail Head Parking or Staging Area	— <u>CUP</u>	— <u>CUP</u>	CUP	CUP	CUP	— <u>CUP</u>	17.40.210
Civic Uses							
Cemetery	_	_	CUP	CUP	CUP	_	
Churches and Community Assembly	_	_	_	CUP	CUP	_	
Community Services: Cultural centers, living history facilities Minor	_	_	_	CUP	— <u>CUP</u>	_	
Intensive	— <u>CUP</u>	— <u>CUP</u>	— <u>CUP</u>	CUP	CUP		
Schools: College and University	_	_	_	CUP	_	_	17.40.230
Elementary and Secondary, Private	_	_	<u>—</u>	CUP	<u> </u>	_	
Transportation							
Airports, Airstrips, and Heliports	CUP	CUP	CUP	CUP	CUP	CUP	17.40.070
Utility and Communication		•					
Communication Facilities	A_/ CUP	A_/ CUP	A_/ CUP	A_/ CUP	A_/ CUP	CUP	17.40.130
Public Utility Service Facilities: Intensive	_	CUP	CUP	CUP	CUP	CUP	17.40.250
Minor	P	P	P	P	Р	P	

LA: Limited Agricultural PA: Planned Agricultural AG: Agricultural Grazing RL: Rural Lands FR: Forest Resource TPZ: Timber Production Zone	C N	UP COME IN THE INTERIOR IN	Permitted Al Administrative Temporary u Conditional u Minor use pe Temporary m Jse not allow	we permit rese permit rese permit requires	equired (17 equired (17 required/ ed (17.52.0 e permit (1	7.52.07 <u>6</u> 0) 020)	
USE TYPE	LA	PA	AG	RL	FR	TPZ	Specific Use Reg.
Wind Energy Conversion System	See Table 17.40.390.1 (WECS Use Matrix)					17.40.390	

NOTES:

17.21.030 Development Standards

<u>Permitted Allowed</u> uses and associated structures shall comply with the following development standards in addition to any other applicable requirements of this Title, <u>unless a variance is obtained in compliance with Section 17.52.070 (Variance)</u>:

¹Administrative permit when plant material grown for restocking purposes; all other purposes require Conditional Use Permit.

²⁻¹In FR and TPZ only, logging camps and sawmills may be allowed by CUP.

²Dogs used for herding or guardian purposes in <u>commercial</u> ranching or browsing operations are allowed by right subject to licensing requirements of Animal Control in compliance with Title 6.

³ Subject to the issuance of an Administrative Permit, unless otherwise specified in 17.40.220

... 10/1/2012

Table 17.21.030 Agricultural, Rural Lands and Resource Zones Development Standards

	LA	PA	AG	TPZ	FR	RL
Minimum Lot Size ¹ .	10 acres or as designated	10 acres or as designated	40 acres or as designated	160 acres	40 acres below 3,000 ft. elev. or as designated; 160 acres 3,000 ft. and higher	2010 acres or as designated *Optional 10 acre minimum
Setbacks: (in feet) Agricultural (ag) structure, Front, secondary front, sides, rear	50	50	50	50.	50	50
Non-ag structure, Front, <u>secondary</u> <u>front,</u> sides, rear	30	30	30	30	30	30
Building Height: (in feet) Ag structure	50	50	50	50	50	50
Non-ag structure	45	45	45	45	45	45
Lot Frontage (in feet)	200	150	200	200	200	150

Notes:

An agricultural preserve may consist of a lot or <u>contiguous</u> adjacent lots of between 10 and 20 acres in compliance with Section 17.40.060 (Agricultural Preserves and Zones, etc.)

² Lots that are created for access road, parking areas, common area landscaping and open space purposes are exempt from the area and width standards of the respective zones

CHAPTER 17.22 – COMMERCIAL ZONES

Sections:

17.22.010 Purpose and IntentZones Established; Applicability
 17.22.020 Matrix of Permitted Allowed Uses
 17.22.030 Commercial Zone Development Standards

17.22.010 Purpose and IntentZones Established; Applicability

- As provided in the General Plan Policy 2.2.1.2, this Chapter establishes a number of A. commercial zones to direct specific categories of commercial uses to the appropriate areas of the County. The purpose of the commercial zones is to achieve the following: Provide a full range of retail, office, and service uses for the residents, businesses and visitors of the County. Provide lands suitable for commercial development to enhance economic growth, expand the local tax base, and provide employment opportunities in the County. Provide a clear and concise set of procedures and requirements for commercial development. Maintain and improve the character of existing commercial centers and core areas while providing for the expansion and full utilization of underdeveloped and undeveloped properties within those areas. Ensure that adequate infrastructure and services are available to serve the commercial needs of business owners and customers. Promote stable and attractive commercial development which will be compatible with the neighboring residential uses. This Chapter lists the land useuses that may be allowed within the Commercial zones В. established by Section 17.12.020 (Zoning Map and Zones), describes determines the types of planning permit/approval required for each use and provides basic standards for site layout and building size.
- C. The purposes of the individual various Commercial zones and the manner in which they are applied are as follows.
 - 1. **Commercial, Professional Office (CPO).** The CPO, Professional Office Commercial Zone is intended to regulate the development of land suitable for professional, administrative, and business offices and offices mixed with low to high intensity residential uses. It is intended that this zone be utilized as a transition between residential areas and higher intensity commercial uses by creating an environment which is compatible with adjacent surrounding residential uses while providing adequate economic incentive for development

- of such office space. Retail sales shall bethat are incidental to the primary office uses in this zone, are allowed subject to the provisions of the Ordinance.
- 2. **Commercial, Limited (CL).** The CL, Limited Commercial Zone is intended to designates Zone, designates areas suitable for low-intensity retail and office uses oriented to serving the adjacent surrounding residential area while minimizing conflicts with adjacent the residential uses and outside traffic into the area. Mixed use development compatible with surrounding land use uses would also be appropriate.
- 3. Commercial, Main Street (CM). The CM, Main Street Commercial Zone, is intended to allows for a wide range of pedestrian-oriented retail, office, and service uses, and a-mixed use development comprised of commercial and residential uses. Flexible Development standards are applied to facilitate preservation of historic structures and to encourage new development compatible with the identity of each unique community shall promote pedestrian circulation. This zone is generally limited appropriate for to the downtown areas of historic downtown areas towns or town centers.

El Dorado Diamond Springs

- 4. **Commercial, Community (CC)**. The CC, Community Commercial Zone, is intended to provides for the retail sales, office, and service needs of the residents residing within the surrounding community and to accommodates the commercial and service needs of visitors to the County. Mixed use development compatible with General Plan densities would be is appropriate in this zone.
- 5. **Commercial, Regional (CR)**. The CR, Regional Commercial Zone, is intended to provides for large-scale retail services for a regional trade area. The CR zone applies to regional shopping centers that serve a market beyond the community and are located along arterials and at major intersections that provide convenient automobile access. To maximize retail sales and employment opportunities rResidential uses wouldare generally be inappropriate in the CR zone.
- 6. **Commercial, General (CG)**. The CG, General Commercial Zone is intended to—provides a mix of more intensive commercial uses, such as light manufacturing, automobile repair, and wholesale activity; where outdoor storage or activity commonly occurs; and where residential, civic, and educational uses are limited to avoid conflicts with permitted allowed uses.

*Optional Analysis

7. **Commercial, Rural** (**CRU**). The CRU, Commercial Rural Zone is intendedutilized to provide limited commercial uses to support agricultural, tourism, recreational and resource based industry in the Rural Regions.

* Optional Analysis for Mixed Use Development in Commercial zones may result in amendments to this Section upon approval of proposed General Plan Amendments and approval of Standards (Master Plans) as exampled in Legistar Item 11-0356 7F.246-251/410.

17.22.020 Matrix of Permitted Allowed Uses

Uses are <u>permitted allowed</u> in commercial zones subject to the requirements of this Title as designated in Table 17.22.020 below:

Table 17.22.020 Allowed <u>Land-Use Uses</u> and Permit Requirements for the Commercial Zones

CPO: Commercial, Professional Office CL: Commercial, Limited CM: Commercial, Main Street CC: Commercial, Community CR: Commercial, Regional CG: Commercial, General CRU: Commercial, Rural	P Permitted Allowed use (Article 4) A Administrative permit required (17.52.010) TUP Temporary use permit required (17.52.0760) CUP Conditional Use Permit required/ MUP Minor use permit required (17.52.020) PD Development Plan Permit required (17.52.040) TMA Temporary mobile home permit (17.52.0650) Use not allowed in zone PERMIT REQUIRED BY ZONE Specific Use Regulation							
	CPO	CL	CM	CC	CR	CG	CRU	
Commercial Agricultural Support Services	_	P P P P P P P						17.40.070
Animal Sales and Service: Grooming and Pet Stores	_	Р	Р	P	P	P	_	
Kennel, commercial	_	_	_	P	P	Р	CUP	
Veterinary Clinic	_	Р	Р	Р	Р	<u>P</u> —	Р	
Automotive and Equipment: Fuel Sales	_	<u>—Р</u>	CUP	Р	P	P	CUP	
Paint and Body Shops	_	_	_	CUP	_	P	— <u>CUP</u>	
Repair	<u>—</u>			CUP	CUP	Р	CUP	
Sales and Rental	_	_	_	CUP	CUP	Р	<u>—СUР</u>	
Vehicle Storage	<u> </u>			<u> </u>	_	Р	CUP	17.40.320
Banks and Financial Services	P^4	P	P	P	P	P	<u>—Р</u>	
Bars and Drinking Establishments	CUP —	<u>—Р</u>	P	P	P	P	P	
Brewery <u>Large Commercial</u>	_	_	CUP	P	P CUP	Р	CUP	
Micro Brewery	<u>CUP</u>	CUP	CUP	<u>CUP</u>	<u>P</u>	<u>P</u>	<u>P</u>	
<u>Brewpub</u>	<u>CUP</u>	<u>P</u>	<u>P</u>	<u>P</u>	<u>P</u>	=	<u>P</u>	
Broadcasting and Recording Studio	P	P — P P P —						
Building Supply Store	_	_	_	P	P	Р	P	17.40.220
Business Support Services	_	_	P	P	P	P	P	

CPO: Commercial, Professional Office CL: Commercial, Limited CM: Commercial, Main Street CC: Commercial, Community CR: Commercial, Regional CG: Commercial, General CRU: Commercial, Rural	A Administrative permit required (17.52.010) TUP Temporary use permit required (17.52.0760) CUP Conditional Use Permit required/ MUP Minor use permit required (17.52.020) PD Development Plan Permit required (17.52.040) TMA Temporary mobile home permit (17.52.0650) Use not allowed in zone Specific to the permit							
Land Use Use Type			Specific Use Regulation					
Edita ese <u>ese Type</u>	СРО	CL	CM	CC	CR	CG	CRU	
Child Day Care Center	A	A	A	A	A	CUP	P	17.40.110
Commercial Recreation: Arcade	_	<u>Р</u>	P	P	P	P	— <u>P</u>	
Indoor Entertainment	_	_	P	P	P	_	_	
Indoor Sports and Recreation	_	<u>—Р</u>	_	Р	P	P	_	
Large Amusement Complex	_	_	_	CUP	CUP	_	_	
Outdoor Entertainment	_	_	_	CUP	CUP	<u> </u>	CUP	
Outdoor Sports and Recreation	_	_	_	_	CUP	_	CUP	17.40.210
Contractor's Office: On siteOn-site	A	A	A	A	A	A	A	17.40.190
Off siteOff-site	TUP	_	TUP	TUP	TUP	TUP	TUP	17.40.190
Employer-sponsored Child Day Care Center	A	<u>—A</u>	_	A	A	A	A	17.40.110
Food and Beverage Retail Sale	_	P	P	P	P	P	P	
Free Food Distribution Center	_	_	_	_	_	CUP	CUP	
Funeral and Internment Services	_	<u>Р</u>	<u>CUP</u> P	P	_	<u>P</u> —	<u>CUP</u> —	
Lodging Facilities: Bed and Breakfast Inn	_	CUP	P	P	_	_	P	17.40.170
Health Resort and Retreat Center	<u> </u>			Р	<u> </u>	<u> </u>	<u>P</u>	17.40.170
Hotel and Motel	<u>CUP</u>	_	P	P	P	_	P	
Maintenance and Repair	_	_	<u>PCUP</u>	P	P	P	P	
Medical Services: Hospital	CUP —	_	_	P	CUP	<u>CUP</u> —	_	
Clinic	<u> </u>	<u> </u>	P	P	P	<u>—</u>	P	
Long-Term Care Facility	<u> </u>	CUP	P	P	<u> </u>	<u> </u>	<u>CUP</u> —	
Mobile/Manufactured Home Sales Lots	_	_	_	A	_	P	_	17.40.220
Offices: Professional	P	P	P	P	— <u>A</u>	_	P	
Medical	Р	<u>P</u> —	Р	Р	_ CUP	<u> </u>	Р	
Recycling Facilities	_	_	_	P/A		P/A	— <u>CUP</u>	17.40.280

CPO: Commercial, Professional Office CL: Commercial, Limited CM: Commercial, Main Street CC: Commercial, Community CR: Commercial, Regional CG: Commercial, General CRU: Commercial, Rural	Permitted Allowed use (Article 4) A Administrative permit required (17.52.010) TUP Temporary use permit required (17.52.0760) CUP Conditional Use Permit required/ MUP Minor use permit required (17.52.020) PD Development Plan Permit required (17.52.040) TMA Temporary mobile home permit (17.52.0650) Use not allowed in zone PERMIT REQUIRED BY ZONE Specific Use Regulation							
Land Use Use Type		1	PERMI	r requi	RED BY	ZONE		Regulation
	СРО	CL	CM	CC	CR	CG	CRU	
Restaurant	CUP	P	P	P	P	_	P	17.35.050.H
Retail Sales and Service: Indoor Sales	_	P	P	P	P	P	P	
Permanent Outdoor Sales	_	CUP —	<u>CUP</u>	P	P	P	P	17.40.220
Temporary Outdoor Sales	A/ T <u>UP</u>	T <u>UP²</u> 1	T <u>UP²¹</u>	A/ T <u>UP</u>	A/ T <u>UP</u>	A/ T <u>UP</u>	A/ T <u>UP</u>	17.40.220
Personal Services	_	P	P	P	P	P	P	
Property Services	_	<u>—Р</u>	_	Р	_	P	<u>P</u>	
Specialized Education and Training	P	P	P	P	_	CUP	_	17.40.230
Storage, Self	_	_	_	CUP	_	P	CUP	17.40.320
Trade School: Indoor	CUP	CUP	_	<u>CUP</u>	_	P	— <u>CUP</u>	
Outdoor	_	_	_	_	_	CUP	<u>CUP</u> —	
Winery: Production	_	_	_	_	_	P	P	
Full-service Facility	_	<u>—Р</u>	<u>PCUP</u>	Р	_	_	Р	
Industrial								
Laundries, Commercial	_	<u>—Р</u>	_	CUP	_	P	<u>—Р</u>	
Light Manufacturing	_	_	CUP ³²	CUP	_	P	CUP	
Ceramic products from compounded clay	_	_		CUP	_	P/CUP ⁴³	CUP	
Lightweight nonferrous metal casting foundry	=	=	CUP ³²	<u>CUP</u>	=	P/CUP ⁴³	<u>CUP</u>	
Mineral Exploration and Mining		Se	e Table 1	7.29.070.1	in Chapte	er 17.29		Chapter 17.29
Printing and Publishing	_	_	_	CUP	_	P	_	
Research and Laboratory Services	P	_		P	_	P	<u>P</u> —	
Storage Yard, Equipment and Material: Permanent	_	_	_	_	—	Р	CUP	17.40.320
Temporary	T <u>UP</u>			T <u>UP</u>	T <u>UP</u>	T <u>UP</u>	T <u>UP</u>	
Wholesale Storage and Distribution	_	_	_	CUP	_	Р	CUP—	

CPO: Commercial, Professional Office CL: Commercial, Limited CM: Commercial, Main Street CC: Commercial, Community CR: Commercial, Regional CG: Commercial, General CRU: Commercial, Rural	P Permitted Allowed use (Article 4) A Administrative permit required (17.52.010) TUP Temporary use permit required (17.52.0760) CUP Conditional Use Permit required/ MUP Minor use permit required (17.52.020) PD Development Plan Permit required (17.52.040) TMA Temporary mobile home permit (17.52.0650) Use not allowed in zone PERMIT REQUIRED BY ZONE Specific Use							
Land Use Use Type		, , ,	PERMI	requii	RED BY	ZONE	1	Regulation
Bana ese <u>ese 1, pe</u>	СРО	CL	CM	CC	CR	CG	CRU	
Agricultural								
Nursery, wholesale plant	_	_	_	CUP	_	P	P	
Packing: off _site products	_	CUP		_	_	P	P	
Residential								
Caretaker Unit: Permanent	A	A	A	A	A	A	A	17 40 120
Temporary	TMA	TMA	TMA	TMA	TMA	TMA	TMA	17.40.120
Child Day Care Home ^{5, 6} Small family day care home	_	<u> PA</u>	_	<u>PA</u>	_	_	<u>—A</u>	17.40.110
Large family day care home	_	A	_	A	_	_	<u>—A</u>	17.40.110
Community Care Facility: Small or Large	CUP	P	<u>_</u> P	P		_	<u>——Р</u>	
Dwelling (as part of a Mixed Use Development)	* <u>See</u> 17.40.180							
Dwelling: Single-unit Detached ⁶	_	CUP	CUP	CUP	_	CUP	CUP	
Emergency Shelter	_	_		CUP	_	P	_	
Employee Housing: Commercial Caretaker, permanent	A	A	A	A	A	A	A	17.40.120
Commercial Caretaker, temporary	TMA	TMA	TMA	TMA	TMA	TMA	TMA	
Construction	_	_	_	_	_	A <u>TUP</u>	A <u>TUP</u>	17.40.190
Home Occupation ⁵⁴				See 7	Table in 1	7.40.170		
Lodging: Vacation Home Rental <u>5</u> ⁶	_	P	P	P	_	_	_	17.40.370
Transitional Housing: Large, only	_	_	_	CUP	_	A	_	17.40.360
Recreation and Open Space								
Golf Course		_		CUP—			— <u>CUP</u>	
Marina: Motorized Craft	_	_	_	CUP	_	CUP	— <u>CUP</u>	
Non-Motorized Craft	_	_	<u> </u>	P	_	<u> </u>	<u>—Р</u>	
Parks: Day Use	P ⁷⁶	P ⁷⁶	P ⁷⁶	P ⁷⁶	P ⁷⁶	_	<u>P⁷⁶</u> —	17.40.210
Nighttime Use	CUP	CUP	CUP	CUP	CUP			17.70.210

Article 2

Rev. 10/1/12

CPO: Commercial, Professional Office CL: Commercial, Limited CM: Commercial, Main Street CC: Commercial, Community CR: Commercial, Regional CG: Commercial, General CRU: Commercial, Rural								
Total Time Time (Trans.)		Specific Use Regulation						
Land Use <u>Use Type</u>	СРО	CL	СМ	CC	CR	CG	CRU	
Snowplay Area	_	_	_	CUP	_	CUP	— <u>CUP</u>	
Special Events, Temporary	T <u>UP</u>	T <u>UP</u>	T <u>UP</u>	T <u>UP</u>	T <u>UP</u>	T <u>UP</u>	T <u>UP</u>	
Swimming Pool	_	CUP	_	CUP	_	_	_	
Tennis Courts	_	CUP	_	CUP	_	_	_	17.40.210
Trail Head Parking and Staging Area	_	_	_	CUP	_	CUP	P	
Civic	1		•	•	1	•	•	
Cemeteries	_	_	_	CUP	_	CUP	_	
Churches and Community Assembly Indoor	P	CUP	P	P	_	CUP	CUP	
Outdoor	CUP	CUP	CUP	<u>CUP</u>	CUP	=	CUP	
Community Services: Intensive	_	_	_	CUP	CUP	CUP	CUP	
Minor	Р	P	P	P	P	_	Р	
Schools: College and University	P	_	CUP	P	CUP	_	_	17 40 220
Elementary and Secondary,	CUP	<u> </u>	CUP	CUP	_	<u> </u>	_	17.40.230
Transportation	1		l	l	•	I		<u> </u>
Airports, Airstrips and Heliports	_	_	_	CUP	_	CUP	_	
Intermodal Facility	CUP	CUP	CUP	CUP	CUP	P	_	
Parking Lot	P	P	P	P	P	Р	P	
Utility and Communications	•	•						
Communication Facilities	A/ CUP	A/ CUP	A/ CUP	A/ CUP	A/ CUP	A/ CUP	A/ CUP	17.40.130
Public Utility Service Facilities: Intensive	CUP	_	_	CUP	CUP	CUP	CUP	17.40.250
Minor	Р	P	P	P	P	P	P	17.40.250
Wind Energy Conversion System		See Table 17.40.390.1 (WECS Use Matrix)					17.40.390	

СРО:	Commercial, Professional		P Permitted Allowed use (Article 4) A Administrative permit required (17.52.010)							
CI.	Office			ary use pe	•					
CL:	Commercial, Limited			J 1			.0 <u>70</u> 0)			
CM:	Commercial, Main Street		1 1 1 1 1 1 1 1 1 1 1 1 1 1 1 1 1 1 1 1							
CC:	Commercial, Community		1 1 1 1 1 1 1 1 1 1 1 1 1 1 1 1 1 1 1 1							
CR:	Commercial, Regional	PD Development Plan Permit required (17.52.040)								
CG:	Commercial, General	TMA	Tempora	ary mobile	home per	mit (17.52	2.0 6 50)			
CRU:	Commercial, Rural		Use not	allowed ir	zone					
	Land UseUse Type			PERMI	r REQUI	RED BY	ZONE		Specific Use Regulation	
	Euna Ose Ose Type	СРО								

NOTES:

17.22.030 Commercial Zones Development Standards

<u>Permitted Allowed</u> uses and associated structures shall comply with the following development standards, in addition to any other applicable requirements of this Title <u>unless a variance is obtained in compliance with Section 17.52.070 (Variance)</u>:

¹Without outdoor ATM or drive through facilities

²¹ Excluding Subsections 17.40.220.E and H: Garage Sales and Itinerant Sales, respectively).

³²Limited to small-scale, artisanal production of goods (See Article 8: Light Manufacturing)

⁴³CUP for larger scale, 'general industrial' use.

⁵⁴ As part of the residential component of a mixed use development.

⁶⁵ As a nonconforming use where lack of infrastructure precludes commercial development. As a rental of an existing legal nonconforming residential structure.

⁷⁶ Allowed as an accessory use

Table 17.22.030.1

Commercial Zones Development Standards

Development Attribute	СРО	CL	CM	CC	CR	CG	CRU
Minimum Lot Size ¹ (in square feet)	6,000	4,000	None	4,000	$100,000^{2}$	10,000	10,000
Minimum Lot Width (in feet)	60	60	20	60	70	70	100
Residential Density Range for Mixed Use	See See	ction 17.40		N/A			
Setbacks (in feet) Front and secondary front 23	10	10	Min. 0 Max. 10	10	20	10	30
Sides and Rear ³⁴	0 or 5	0 or 5	0 or 5	0 or 5	0 or 5	0 or 5	30.
Sides and Rear (Abutting R, R1A, R2A R3A, and RE Zoned Land) ⁴⁵	λ,		30				
Maximum Building Heigh (in feet)	t 50	50	50	50	50	50	40
Floor Area Ratio ⁵⁶	.85	.85	2.0	.85	.85	.85	.50

¹ Mixed use development and commercial condominiums subject to Development Plan Permit (17.52.040) 17.040.180.

² Does not limit the creation of new smaller parcels lots within a regional commercial facility.
23 Subject to 17.33.050.A.1 (Landscaping Ordinance) requirements in the site planning and design manual.

 $[\]frac{34}{2}$ Zero lot line with fireproof wall and no openings, meeting building and fire code requirements, otherwise the 5 foot setback

⁴⁵ Subject to 17.33.050.A.2 (Landscaping Ordinance) requirements in the site planning and design manual.

 $[\]frac{56}{2}$ Ratio of allowable floor area to lot area.

⁷ Lots that are created for access road, parking areas, common area landscaping and open space purposes are exempt from the area and width standards of the respective zones

CHAPTER 17.23 – INDUSTRIAL AND RESEARCH AND DEVELOPMENT ZONES

Sections:

17.23.010	Purpose and IntentZones Established; Applicability
17.23.020	Matrix of Permitted Allowed Uses
17.23.030	Development Standards
17.23.040	Design Standards

17.23.010 Purpose and IntentZones Established; Applicability

- A. The purpose of tThis Chapter is to achieve the following:establishes several Industrial zones to provide for a full range of light and heavy manufacturing, including manufacturing, processing, distribution and storage. Industrial uses in the Rural Regions are limited to those which support agricultural uses or resource based industries such as mineral extraction or timber production. In addition, a Research and Development Zone is established to provide areas for high technology, non-polluting manufacturing plants, research and development facilities, corporate/industrial offices, and support service facilities in a rural or campus-like setting, such as a business park environment. [General Plan Policy 2.2.1.2]
 - 1. Provide a full range of zones that will encourage high technology, manufacturing and other industrial development within the county in order to enhance economic growth, expand the local tax base, and provide employment opportunities for its residents;
 - 2. Provide lands suitable for industrial development while protecting the labor force on adjacent property by restricting activities which have the potential to produce objectionable influences, such as odor, gas fumes, dust, smoke, noise, vibrations, glare, heat, electrical interference, and radioactive or other waste material beyond the confines of the industrially zoned site;
 - 3. Protect residential, agricultural and other nonindustrial uses by separating them from industrial activities, and by prohibiting the use of such industrially zoned land for residential or other related nonindustrial activities:
 - 4. Provide a clear and concise set of procedures, standards and requirements for industrial development.
 - 5. Provide lands suitable for research and development facilities such as high technology, non polluting manufacturing plants and related uses, while ensuring a high quality, aesthetic environment through design standards, procedures and requirements.
- B. This Chapter further provides regulations applicable to each industrial zone established in Section 17.12.020 (*Zoning Maps and Zones*). The industrial zones are as follows:

- 1. Industrial Light (IL). The IL, Industrial Light zone is intended to provide areas applied to lands for manufacturing and associated retail or service activities, wholesaling, and other industrial uses, where the primary activity is conducted within a building or buildings, or in outdoor storage or activity areas. Conditional Use Permits shall be required for those uses which, by their nature, have the potential to produce or emit noise, odor, fumes, dust, smoke, vibrations, glare, heat, electrical interference or waste material beyond the confines of the property boundaries.
- Industrial Heavy (IH). The IH zone is applied to areas which may also be suitable for more intensive industrial uses, including manufacturing, assembling, fabrication and processing, bulk handling, storage, warehousing and trucking. The uses associated with this district are likely to generate significant levels of truck traffic, noise, pollution, vibration, dust, fumes, odors, radiation, radioactivity, poisons, pesticides, herbicides, or other hazardous materials, fire or explosion hazards, or other undesirable conditions. A Conditional uses permits is required for uses in this district haveing the potential to pose a safety hazard or produce particulate matter., thus being subject to various state and/or federal environmental laws. Heavy industrial districts are unsuitable adjacent to residential districts and some commercial uses. Dwellings, care centers, and certain commercial uses are not permitted allowed. Uses allowed within IL (Light Industrial) districts are allowed, provided that the uses are subordinate to and do not restrict heavy industrial uses in the zone. Conditional uses require impact statements to determine their compatibility with adjacent and nearby uses. Activity at heavy industrial sites consists predominantly of trucks, rather than passenger vehicles, and the road system is built to support truck traffic. Provisions for pedestrians are not required.
- 2. Industrial Platted Lands (I-PL). Lands zoned Industrial within the Rural Regions shall be zoned I-PL. Said lands shall be subject to the requirements under Section 17.27.100 (PL Combining Zone) as well as the permitted uses and development standards under Tables 17.23.020 and 17.23.030, respectively.
 - **Research and Development (R&D).** The R&D, Research and Development zone is intended to provide areas for the location of high technology, non-polluting manufacturing plants, research and development facilities, corporate and/industrial offices, and support service facilities in a rural or campus-like setting, such as a business park environment and related facilities in a campus-like setting.

17.23.020 Matrix of Permitted Allowed Uses

Uses are permitted allowed in the following zones subject to the requirements of this Title as designated in Table 17.23.020 below:

Table 17.23.020 Industrial/R&D Zones Use Matrix

—I <u>L</u> : Industrial <u>Low</u> <u>IH: Industrial High</u> R&D: Research & Development <u>IH-PL: Industrial High</u> - Platted Land	P Permitted Allowed use (Article 4) A Administrative permit required (17.52.010) TUP Temporary use permit required (17.52.0760) CUP Conditional use Permit required/ MUP Minor use permit required (17.52.020) TMA Temporary mobile home permit (17.52.0650) — Use not allowed in zone Specific Use						
USE TYPE	I <u>L</u>	I-PL<u>IH</u>	R&D	Specific Use Reg. I-PL			
Industrial							
Automotive and Equipment: Salvage and Wrecking Yard	CUP	CUP	_				
Hazardous Material Handling	CUP	CUP	CUP				
Industrial: General	P/CUP	P/CUP	CUP				
Specialized	CUP	CUP	_				
Laundries, Commercial	P	_	-				
Light Manufacturing	Р	_	Р				
Ceramic products from compounded clay	. P	_	P/CUP ¹				
Lightweight nonferrous metal casting foundry			17001				
Mineral Exploration and Mining	See Table 17.29.070.1 in Chapter 17.29						
Printing and Publishing	P	_	P				
Research and Laboratory Services	P	-	P				
Slaughterhouse	CUP	CUP	_				
Storage Yard: Equipment and Material Permanent	Р	Р	<u>_P</u>	17.40.320			
Temporary	<u>TP</u>	<u>P</u>	T <u>UP</u>	Ŧ			
Wholesale Storage and Distribution	P	<u>CUP</u>	P	_			
Commercial							
Adult Business Establishment	A	—	—	17.40.040			
Agricultural Support Services	_	P					
Animal Sales and Service: Veterinary Clinics	— <u>CUP</u>	_	P CUP	17.40.070			
Automotive and Equipment: Paint and Body Shops	Р						
Repair Shop	Р	<u>—</u>	<u> </u>				
Vehicle Storage	Р	<u>CUP</u>		17.40.320			

——IL: Industrial Low IH: Industrial High R&D: Research & Development IH-PL: Industrial High - Platted Land	A Ad T <u>UP</u> Ter CUP Cor MUP Mir TMA Ter	A Administrative permit required (17.52.010) TUP Temporary use permit required (17.52.0760) CUP Conditional use Permit required/ MUP Minor use permit required (17.52.020) TMA Temporary mobile home permit (17.52.0650) — Use not allowed in zone Specific Use						
USE TYPE	I <u>L</u>	I-PL <u>IH</u>	R&D	Specific Use Reg. I-PL				
Banks and Financial Services	_	_	P					
Bars and Drinking Establishments	CUP	_	_					
Brewery	P	_	— <u>CUP</u>					
Building Supply Store	P	_	_	17.40.220				
Business Support Services	_	_	P					
Distillery	P	_	— <u>CUP</u>					
Commercial Recreation: Indoor Entertainment	_	_	A/CUP					
Indoor Sports and Recreation	CUP	<u>—</u>	Р					
Outdoor Entertainment	<u> </u>	<u> </u>	CUP					
Outdoor Sports and Recreation	<u> </u>	<u>—</u>	P	17.40.210				
Employer sponsored-Child Day Care Center	A	_	A	17.40.110				
Mobile/Manufactured Home Sales Lot	A	_	_	17.40.220				
Offices: Professional and Medical		_	P					
Printing and Publishing	P	_	P					
Recycling Facilities	P/A	<u>CUP</u>	_	17.40.280—				
Restaurant	P ²	_	P					
Retail Sales and Service: Indoor Sales	CUP	_	P					
Permanent Outdoor Sales	A	CUP	A/CUP	17 40 220				
Temporary Outdoor Sales	A/T <u>UP</u>	A/T <u>UP</u>	A/T <u>UP</u>	17.40.220				
Personal Services			P					
Property Services	P	<u> </u>	P					
Specialized Education and Training	_	_	P					
Trade School, indoor or outdoor	P	_	_					
Wineries ³ Production Facilities	P	P	— <u>CUP</u>	17. 40.400				
Residential								
Contractor's Office:	A	A	A	17.40.190				

——I <u>L</u> : Industrial <u>Low</u> <u>IH: Industrial High</u> R&D: Research & Development <u>IH-PL: Industrial High</u> - Platted Land	P Permitted-Allowed use (Article 4) A Administrative permit required (17.52.010) TUP Temporary use permit required (17.52.0760) CUP Conditional use Permit required/ MUP Minor use permit required (17.52.020) TMA Temporary mobile home permit (17.52.0650) — Use not allowed in zone						
USE TYPE	I <u>L</u>	I-PL <u>IH</u>	R&D	Specific Use Reg. I-PL			
On siteOn-site				Negit 12			
Off-siteOff-site	TUP	TUP	TUP				
Employee Housing: Commercial Caretaker, permanent	A	CUP	A	17.40 <u>.</u> 120			
Commercial Caretaker, temporary	TMA	—	TMA				
Construction	<u>ATUP</u>	<u>TUP</u>		17.40.190 A			
Civic							
Cemetery	CUP		_				
Churches and Community Assembly <u>Indoor only</u>	_	_	CUP				
Community Services: Intensive	P		P				
Schools: College and University	_	_	CUP	,_ ,			
Elementary and Secondary, private	<u>—</u>	— CU	CUP	17.40.230			
Transportation		I					
Airports, Airstrips, and Heliports	CUP	<u>CUP</u>	CUP	_			
Intermodal Facility	Р	_	Р				
Parking Lot, Public	P	_	P				
Utility and Communication							
Communication Facilities	P/A	CUP	P/A	17.40.130			
Public Utility Service Facilities: Intensive	CUP	CUP		17.40.250			
Minor	P	_	P				
Wind Energy Conversion System		See Table 17.40.390.1 (WECS Use Matrix)		17.40.390			
Recreation and Open Space							
Special Events, temporary	T <u>UP</u>	_	T <u>UP</u>				
Agricultural							
Crop land <u>Production</u>	_	P	_				
Grazing	_	P	_				

	—IL: Industrial Low IH: Industrial High R&D: Research & Development IH-PL: Industrial High - Platted Land	P Permitted Allowed use (Article 4) A Administrative permit required (17.52.010) TUP Temporary use permit required (17.52.0760) CUP Conditional use Permit required/ MUP Minor use permit required (17.52.020) TMA Temporary mobile home permit (17.52.0650) — Use not allowed in zone			
	USE TYPE	I <u>L</u>	I-PL <u>IH</u>	R&D	Specific Use Reg. I-PL
	Livestock, High Density	CUP	CUP		
	Nursery, plants: Wholesale	P	P		
	Orchards and Vineyards		P		
l	Packing: On siteOn-site products	_	Р	_	
	Off site Off-site products	Р	P	_	
	Produce Sales		CUP	_	
	Timber	_	P		
	NOTES: ¹ CUP for larger, general industrial-sca ² On site On-site for employee use, only ³ Not subject to Winery Ordinance (Sec	·.	00).		

17.23.030 Development Standards

Permitted Allowed uses and associated structures shall comply with the following development standards, in addition to those under Section 17.23.040, and any other applicable requirements of this Title unless a variance is obtained in compliance with Section 17.52.070 (Variance).:

Table 17.23.030 Industrial/R& D Zones Development Standards

Development Attribute <u>5</u>	I <u>L</u>	<u>IH</u>	R&D	
				I-PL
Minimum Lot Size (in square feet)	20,000.	20,000 ⁴	10,000	20 0001
				20,000 ¹
Minimum Lot Width (in feet)	<u>60</u> 100.	<u>60</u>	100 <u>60</u>	
		<u>00</u>		100<u>60</u>
Setbacks: (in feet) Front and secondary front 21	10	<u>30</u>	20	
				30
Sides	0 ³² or .	<u>30</u>	0^{32} or 5.	
				30
Rear	10 .	<u>30</u>	10	

				30
Sides and Rear (Abutting residentially zoned land) ⁴³	<u>10 or 30</u>	<u>50</u>	10 or 30	
				50
Maximum Building Height (in feet)	50	<u>50</u>	50	
				50
Floor Area Ratio (FAR) ⁵⁴	0.85	<u>0.85</u>	0.50	0.25<u>0.85</u>

Notes:

17.23.040 Design Standards

- A. Research and Development Zones. Design standards for the Research and Development Zone are contained in the County's adopted site planning and design manual. The Design Review process shall determine whether the structure is in compliance with the adopted design standards.
- 1. Architectural Design. Architectural treatment shall be applied to all elevations of a building facing public areas, to include roads, parking lots, pedestrian walkways, open space, and adjacent residential developments. To eliminate design review discretion while ensuring continuity among buildings, the architecture of any structure allowed in the Research and Development zone shall be deemed in compliance with acceptable community design criteria when:

	a. Any of the following building materials
are used:	
1.	Glass curtain-wall;
2.	Poured in place concrete and precast concrete siding;
3.	Brick or stone masonry;
4.	Tile;
5.	
6.	Plaster or stucco finishes; and
7.	Pre finished metal paneling not to exceed twenty-five
percent of the exterior w	
h	The following architectural standards are applied:

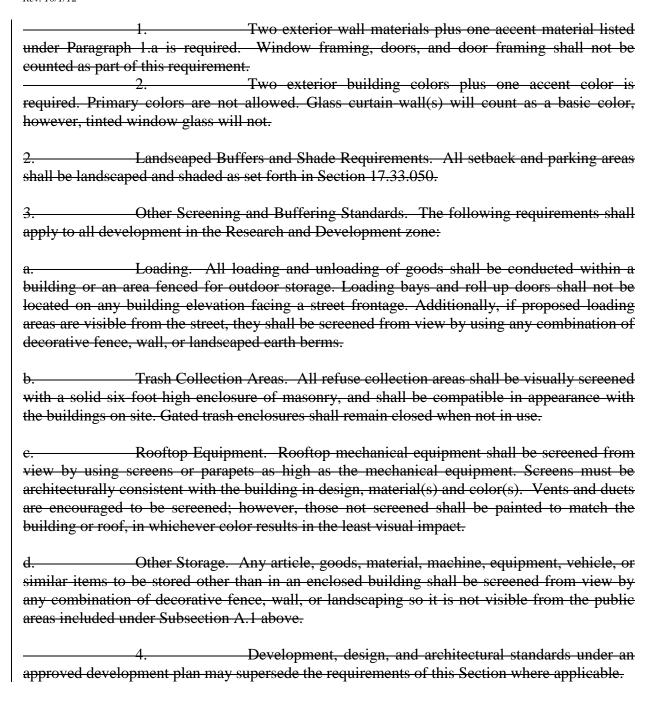
[—] Subject to Paragraph 17.27.100.E.3 (PL Combining Zone). Subject to Paragraph 17.30.050.A.1 (Landscaping Ordinance) requirements in the site planning and design manual.

³²Zero lot line with fireproof wall and no openings meeting building and fire code requirements, otherwise the 5 ft. setback applies.

⁴³ Subject to Paragraph 17.30.050.A.2 (Landscaping Ordinance) requirements in the site planning and design manual.

⁻⁴⁵Ratio of allowable floor area to site area.

⁵ Lots that are created for access road, parking areas, common area landscaping and open space purposes are exempt from the area and width standards of the respective zones



CHAPTER 17.24 — RESIDENTIAL ZONES

Sections:

17.24.010	Purpose and IntentZones Established; Applicability
17.24.020	Matrix of Permitted Allowed Uses
17.24.030	Residential Zone Development Standards

17.24.010 Purpose and IntentZones Established; Applicability

- A. The purpose of tThis Chapter is to achieve the following: establishes residential zones as provided in the General Plan to accommodate a range of housing types, including single-family and multi-family housing for households of various income levels.
- B. This Chapter lists the <u>land useuses</u> that may be allowed within the residential zones established by Section 17.12.020 (Zoning Map and Zones), determines the type of planning permit/approval required for each use, and provides basic standards for site layout and building size.
- C. The <u>manner in which purposes of</u> the single-unit and multi-unit residential zones and the manner in which they are applied are as follows:
 - 1. Multi-unit Residential (RM). The RM, Multi-unit Residential Zone—is intended to identify identifies those lands which are most capable of supporting the highest density of development within the County, based on topography, infrastructure, and circulation availabilities and constraints, as well as proximity to employment centers, public facilities, recreation, and shopping. It is further intendedapplied to regulate and promote the development of multi-unit dwellings, including apartments, condominiums, and townhouses, while ensuring compatibility with adjacentsurrounding lower density residential neighborhoods. Detached or attached residential dwellings are also considered an appropriate type of development allowed in accordance with the standards set forth in this Chapter, and under an approved development plan providing the minimum density of at least 5 dwelling units per acre is met.standards of this Chapter General Plan Policy 2.2.1.2 are met. It is further intended that tThis zone beis utilized in Community Regions and Rural Centers to meet affordable housing goals identified in the Housing Element of the General Plan. Mobile home and manufactured home land lease development shall also be permitted allowed within this zone (see GP Policy 2.2.1.2). This zone is applicable to lands designated as Multi-Family Residential (MFR) in the General Plan.
 - 2. Single-unit Residential (R). The Single-unit Residential Zone is intended to protect the residential characteristics of an area and to promote a suitable environment for residential living. It is further intended used to promote and regulate the development of higher density, single-unit dwellings, and accessory structures and uses. Minimum lot size designations of R1 and R20K are applied

to this zone based on surrounding <u>land useuse</u> compatibility, and physical and infrastructural constraints. Said designations represent the minimum lot size <u>inof</u> 6,000 and 20,000 square <u>foot unitsfeet</u>, respectively. <u>This zone is applicable to lands designated as High Density Residential (HDR) in the General Plan.</u>

- 3. One-acre Residential (R1A). The R1A, One-acre Residential Zone, is intendedused to create a more dispersed suburban residential character to an area and to minimize required services by providing for and regulating medium density residential development at the highest range of one dwelling unit per acre. Accessory structures and uses and limited low-intensity commercial agricultural pursuits (not for commercial purposes) (crop lands, orchards, raising and grazing of domestic farm animals) are considered compatible with this zone. This zone is applicable to lands designated as Medium Density Residential (MDR) in the General Plan and may be applied to High Density Residential lands where infrastructure to serve higher densities is not yet available.
- 4. Two-acre Residential (R2A). The R2A, Two-acre Residential Zone, is intendedutilized to create a more dispersed suburban residential character to an area and to minimize required services by providing for and regulating medium density residential development at the mid-range of one dwelling unit per two acres. Accessory structures and uses and limitednon low-intensity commercial agricultural pursuits (crop lands, orchards, raising and grazing of domestic farm animals)-are considered compatible with this zone. This zone is applicable to lands designated as Medium Density Residential (MDR) in the General Plan.
- 5. Three-acre Residential (R3A). The R3A, Three-acre Residential Zone, is intendedutilized to create a more dispersed residential character to an area and to minimize required services by providing for and regulating the development of medium density residential development at the lowest range of one dwelling unit per three acres. Agricultural Accessory structures and uses and limited low-intensity commercial agricultural pursuits (crop lands, orchards, raising and grazing of domestic farm animals) are considered compatible with this zone. This zone is applicable to lands designated as Medium Density Residential (MDR) in the General Plan.
- **Residential Estate (RE)**. The RE, Residential Estate Zone is intended to preserve the rural character of an area and to minimize required services by providing for and regulating the development of low density and rural residential development at a range of densities to include one dwelling unit per five acres and one dwelling per 10 acres. Minimum lot size designations of —5 and —10 are applied to this zone based on surrounding land useuse compatibility, physical and infrastructural constraints, and General Plan land useuse designation. Said designations represent the minimum number of acres permitted allowed for each lot. Agricultural structures and uses are considered compatible with this zone., as accessory to the residential use of the property.

17.24.020 Matrix of Permitted-Allowed Uses

Uses are <u>permitted allowed</u> in the following zones subject to the requirements of this Title as designated in Table 17.24.020 below:

Table 17.24.020 Residential Zone Use Matrix

RM: Multi-unit Residential R1, R20K: Single-unit Residential R1A: One-acre Residential R2A: Two-acre Residential R3A: Three-acre Residential RE: Residential Estate NS: Neighborhood Service	P Permitted Allowed use PD Planned Development Permit required (17.52.040) A Administrative Permit required (17.52.010) CUP Conditional Use Permit / MUP —Minor use Permit required (17.52.020) TMA —Temporary Mobile Home Permit required (17.52.050) TUP Temporary use permit required (17.52.060) — Use not allowed in zone PERMIT REQUIRED BY ZONE						
LAND USE TYPE	RM	R1, R20K	R1A	R2A	R3A	RE	Specific Use Regulation
Residential							
Child Day Care Home: Small Family Day Care Home	Р	Р	Р	Р	Р	Р	17.40.110
Large Family Day Care Home	CUP	A	A	A	A	A	
Community Care Facility: Small (serving 6 or fewer)	<u>Р</u>	P	P	P	P	P	
Large (serving 7 or more)	— <u>CUP</u>	CUP	CUP	CUP	CUP	CUP	
Dwelling: Multi-unit	P	<u>—</u>	_	_		_	
Single-unit, attached	P	P	_	_	_	_	
Single-unit, detached	P D ¹	Р	P	P	P	Р	
Temporary During Construction		P	P	P	P	P	17.40.190
Employee Housing: Agricultural- Six or fewer Seasonal Worker	=	<u>P</u>	<u>P</u>	<u>P</u>	<u>P</u>	<u>P</u>	
Seasonal Worker in compliance with standards			<u>A</u>	<u>A</u>	<u>A</u>	<u>A</u>	17.40.120
Seasonal Worker not in compliance with standards			<u>CUP</u>	<u>CUP</u>	<u>CUP</u>	<u>CUP</u>	
Construction	<u>TUP</u>	<u>TUP</u>	TUP	<u>TUP</u>	<u>TUP</u>	<u>TUP</u>	<u>17.40.190</u>
Guest House	_	P	P	P	P	P	17.40. 150
Hardship Mobile Home	_	TMA	TMA	TMA	TMA	TMA	17.40.190
Kennel, private	_	_	_	_	_	CUP	17.40.080
Mobile/Manufactured Home Park	CUP	CUP	CUP	CUP	CUP	CUP	_
Room Rental: One bedroom, only		Р	P	P	P	P	

RM: Multi-unit Residential R1, R20K: Single-unit Residential R1A: One-acre Residential R2A: Two-acre Residential R3A: Three-acre Residential RE: Residential Estate NS: Neighborhood Service	P Permitted Allowed use PD Planned Development Permit required (17.52.040) A Administrative Permit required (17.52.010) CUP/ Conditional Use Permit / MUP —Minor use Permit required (17.52.020) TMA —Temporary Mobile Home Permit required (17.52.050) TUP Temporary use permit required (17.52.060) — Use not allowed in zone PERMIT REQUIRED BY ZONE						
LAND USE <u>USE</u> <u>TYPE</u>	RM	R1, R20K	R1A	R2A	R3A	RE	Specific Use Regulation
Secondary Dwelling		P	P	P	P	P	17.40. 300
Transitional Housing: Small (serving 6 or fewer)	Р	Р	Р	Р	Р	Р	17.40.360
Large (serving 7 or more)	CUP	CUP	CUP	CUP	CUP	CUP	2,11,000
Agricultural							
Animal Keeping		<u>Se</u>	ee Table in	17.40.080			17.4\$.080
Barn/Stable, private; Storage structure ²	_	—	P	P	P	P	17.40.030
Crop land Production	_	_	_	_	P	P	
Grazing	_	_	_	_	P	P	
Nursery, plants: Wholesale	_	_	_	_	_	CUPP	
Orchards and Vineyards	_	_	_	_	P	P	
Packing, on siteon-site products	_	_	_	_	<u>P</u> —	P	
Processing, on site on-site products	_	_		_	— <u>CUP</u>	CUP	
Produce Sales Sale of produce grown on siteonsite	_	— <u>A</u>	TUPP	TUPP	TUP/ MUPP	A/ MUP <u>P</u>	17.40.240
Commercial							
Child Day Care Center	_		_	_	_	_	17.40.110
Contractor's Office: On-siteOn-site	A <u>TUP</u>	A <u>TUP</u>	<u>AT</u>	A <u>TUP</u>	A <u>TUP</u>	A <u>TUP</u>	17.4φ.190
Home Occupation		<u>S</u>	See Table in	<u>17.40.160</u>			17.4\$.160
Lodging Facilities: — Bed and Breakfast Inn	<u>Р</u>	CUP	CUP	CUP	CUP	CUP	17.40.170
— Rooming House	₽	_		<u>—</u>			
Vacation Home Rental	A	A	A	A	A	A	17.40. 370
Mixed Use Development	PD^2	_	_	_			17.40. 80 . <u>A</u>B
Outdoor Retail Sales: Garage Sales	P	P	P	P	P	P	17.40.220
Seasonal Sales	_	_	_	_	_	A	

RM: Multi-unit Residential R1, R20K: Single-unit Residential R1A: One-acre Residential R2A: Two-acre Residential R3A: Three-acre Residential RE: Residential Estate NS: Neighborhood Service	MUI TM <i>i</i>	PD Planned Development Permit required (17.52.040)					
LAND USEUSE TYPE	RM	R1, R20K	R1A	R2A	R3A	RE	Specific Use Regulation
Ranch Marketing	_	_	_	_	_	CUP	17.40.260
Temporary Real Estate Sales Office	A	A	A	A	A	A	17.40.330
Wineries	_	_	_	_	_	CUP ³	17.40400
Industrial							
Mineral Exploration	A	A	A	A	A	A_/ CUP	Chapter 17.29
Mining	CUP	CUP	CUP	CUP	CUP	CUP	Chapter 17.29
Storage Yard: Equipment and Material Temporary	T <u>UP</u>	T <u>UP</u>	T <u>UP</u>	T <u>UP</u>	T <u>UP</u>	T <u>UP</u>	
Recreation and Open Space							
Golf Course	CUP	CUP	CUP	CUP	CUP	CUP	
Hiking and Equestrian Trail	P	P	P	P	P	P	
Marina, Non-motorized Craft	_	_	_	_	_	CUP	
Parks (Public): Day Use	P	P	P	P	P	Р	17.40.210
Nighttime Use	CUP	CUP	CUP	CUP	CUP	CUP	
Picnic Area	<u>A/</u> CUP	<u>A/</u> CUP	A/ CUP	A/ CUP	A/ CUP	A/ CUP	
Private Recreation Area	PD/ CUP	PD/CUP	PD/CUP	PD/ CUP	PD/ CUP	PD/ CUP	
Resource Protection and Restoration	P	P	P	P	P	P	
Swimming Pool, public	CUP	CUP	CUP	CUP	CUP	CUP	
Tennis Court, public	CUP	CUP	CUP	CUP	CUP	CUP	17.40.210
Trail Head Parking or Staging Area	_	CUP	CUP	CUP	CUP	CUP	
Civic							
Cemetery	CUP	CUP	CUP	CUP	CUP	CUP	
Churches and Community Assembly	CUP	CUP	CUP	CUP	CUP	CUP	

RM: Multi-unit Residential R1, R20K: Single-unit Residential R1A: One-acre Residential R2A: Two-acre Residential R3A: Three-acre Residential RE: Residential Estate NS: Neighborhood Service	P PD A CUF MUI TMA TUF	50)					
		PERMIT	REQUI	RED BY	ZONE		
LAND USE TYPE	RM	R1, R20K	R1A	R2A	R3A	RE	Specific Use Regulation
Community Services: Minor	CUP	CUP	CUP	CUP	CUP	CUP	
Schools: Elementary and Secondary, private	CUP	CUP	CUP	CUP	CUP	CUP	17.40.230
Utility							
Communication Facilities	A_/ CUP	A_/ CUP	A_/ CUP	A_/ CUP	A_/ CUP	A_/ CUP	17.40130
Public Utility Service Facilities: Intensive	CUP	CUP	CUP	CUP	CUP	CUP	17.40250
Minor	P	Р	P	P	Р	Р	'
Wind Energy Conversion System		See Table 1	7.40.390.1 (WECS Use	e Matrix)		17.40.390

NOTES:

¹By Development Plan Permit, only Requires minimum General Plan density to be met. Planned Development application required unless in compliance with adopted Traditional Neighborhood Design standards found in the site planning and design manual.

² As an accessory use to a primary residence. Allowed as part of a Mixed Use Development, residential component meets minimum General Plan density requirement and is subject to Section 17.40.180.

³ RE 10, only

17.24.030 Residential Zone Development Standards

<u>Permitted Allowed</u> uses and associated structures shall comply with the following development standards in Table 17.24.030 below, in addition to any other applicable requirements of this Title, unless a variance is obtained in compliance with Section 17.52.070 (Variance):

Table 17.24.030 Residential Zones Development Standards

Development Attribute ²	RM	R1	R20K	R1A	R2A	R3A	RE
Minimum Lot Size for Interior Lot	_ 6,000 2,000 sq ft	6,000 sq ft	20,000 sq ft	1 acre	2 acre	3 acre	5 acres or 10 acres or as designated
Minimum Lot Size for Corner Lot	27,500 3,500 sq ft	7,500 sq ft	20,000 sq ft	1 acre	2 acre	3 acre	5 acres or 10 acres as designated
Minimum Lot Width for Interior Lot (in feet)	60 <u>or 20</u>	60	100	100	150	200 150	250 100
Minimum Lot Width for Corner Lot (in feet)	75 <u>or 35</u>	75	100	100	150	200 150	250 100
Residential Density Range	See G.P. Policy 2.2.1.2 (MFR)		1 pri	mary plus 2 nd	dwelling unit	per lot	
Setbacks ¹ : (in feet) Front	20	20	30	30	30	30	30
Secondary Front	<u>15</u>	<u>15</u>	<u>20</u>	<u>25</u>	<u>30</u>	<u>30</u>	<u>30</u>
Side <u>*</u>	5	5	10	15	20	30	30
Rear	15	15	30	30	30	30	30
Agricultural Structure	<u>—</u>	<u>—</u>	<u>—</u>	50	50	50	50
Maximum Height (in feet)	4 <u>550</u>	40	40	45	45	45	45
Maximum <u>Lot</u> Coverage ²	None 50%	None 35%	35% <u>None</u>	None 35% 25%	None 25%	None 20%	None 20%

NOTES: ¹ May be subject to agricultural setbacks under Section 17.30.030 if <u>adjoiningadjacent to</u> agricultural zones or fire safe setbacks if over one acre in lot size.

² All area coverage calculations shall be of structures measured from the outside walls at ground level and shall not include roof eaves. Uncovered paved areas are not included in coverage calculations.

Lots that are created for access road, parking areas, common area landscaping and open space purposes are exempt from the area and width standards of the respective zones

CHAPTER 17.25 – SPECIAL PURPOSE ZONES

Sections:

17.25.010	Purpose and IntentZones Established; Applicability
17.25.020	Matrix of Permitted Allowed Uses
17.25.030	Special Purpose Zone Development Standards

17.25.010 Purpose and IntentZones Established; Applicability	
A. The purpose of sSpecial purpose zones are used to provide for, promote and regular certain recreational, transportation and open space land useuses is to achieve to following:	
1. Identify areas suitable for public and private recreational opportunities a facilities on a regional basis, consistent with the General Plan.	ınd
2. Encourage economic development by providi opportunities for tourism and recreation-based businesses to expand and develop in appropriareas of the County, while minimizing conflicts with adjacent land useuses.	
3. Establish development standards for public and privarecreational development to protect the public health, safety, and welfare as well as the privarent and quiet of surrounding property owners.	
4. Protect and preserve the established and propostransportation corridors within the County.	sed
5. Provide areas for transportation-related facilities a services that do not create a conflict between the existing and future transportation needs of County.	
6. Identify, protect, and regulate lands set aside as open sparable lands, areas not suitable for development, natural resources, scenic viewsheds, outdo passive recreation areas, important watersheds, riparian areas and aquifers, and rathreatened, and endangered species and their habitats.	oor
B. This Chapter lists the land useuses that may be allowed within the special purport of the second stabilished by Section 17.12.020 (Zening Man and Zenes), determines the transfer.	

- B. This Chapter lists the <u>land useuses</u> that may be allowed within the special purpose zones established by Section 17.12.020 (Zoning Map and Zones), determines the type of planning permit/approval required for each use, and provides basic standards for site layout and building size.
- C. The purpose of the Special purpose zones and the manner in which they are applied is as follows:
 - 1. Recreational Facilities, Low-Intensity (RFL). The RFL, Low-Intensity Recreational Facilities Zone is <u>intendedapplied</u> to regulate and promote dispersed recreational and tourist accommodating uses and activities primarily

in Rural Regions or Rural Centers of the County where such uses are compatible with adjacent or nearby rural residential, agricultural or resource development. Uses include but are not limited to camping, picnicking, equestrian staging, and river put-in and take-out.

- **Recreational Facilities, High-Intensity (RFH).** The RFH, High-Intensity Recreational Facilities Zone is intended applies to regulate and promote recreational uses and activities with high concentrations of people or activities of a more urban nature, such as recreational vehicle parks, sports fields and complexes, and amusement parks or facilities that are primarily located in Community Regions and Rural Centers. This zone also includes that land set aside for active recreational purposes as part of a subdivision, development plan, specific plan, or other discretionary process
- **Transportation Corridor (TC).** The TC, Transportation Corridor Zone, is intended to protect and preserve established and identified future transportation corridors within the County, including corridors for motor vehicle, bicycle, hiking, equestrian, and rail transportation.
- 4. Open Space (OS). The OS, Open Space Zone, is applied intended to identify and protecttoto—land set aside_—for primarily passive—open space purposes including, but not limited to, the protection of rare and endangered plant or animal habitat; wildlife habitat, such as critical winter deer range and migration corridors; sensitive riparian areas; oak woodlands; visual resources as a part of a development plan or along a designated scenic corridor; and watersheds and groundwater recharge areas. Intensive agriculture is not compatible, although low intensity agriculture such as seasonal grazing may be compatible. Recreational uses that have little impact and do not require substantial permanent structures or facilities are also compatible.

The OS Zone can also designate land set aside to protect agricultural lands covered by an open space easement or as a part of a development plan in an Agricultural District, as identified on the General Plan land use maps, or on other identified agricultural lands.

Where the OS Zone is applied as part of a development plan, the uses allowed under the development plan permit are allowed, including a full range of recreational facilities.

Where the County determines it is necessary or in the public interest, limited infrastructure, including but not limited to, roads, water, wastewater, drainage facilities and other utilities are expressly allowed in the OS zone.

17.25.020 Matrix of Permitted Allowed Uses

Uses are <u>permitted allowed</u> in Special purpose zones subject to the requirements of this Title as designated in Table 17.25.020 below:

Table 17.25.020 Special Purpose Zones Use Matrix

RFL: Recreation Facility-Low RFH: Recreation Facility-High TC: Transportation Corridor OS: Open Space	P Permitted-Allowed use (Article 4) A Administrative permit required (17.52.010) TUP Temporary use permit required (17.52.0760) CUP Conditional Use Permit / MUP Minor use permit required (17.52.020) TMA Temporary mobile home permit (17.52.0650) Use not allowed in zone						
USE TYPE	RFL	RFH	TC	os	Specific Use Regulation		
Agricultural							
Grazing	P	_	_	P			
Timber	P	_	_	CUP			
Recreation and Open Space							
Campground	CUP	CUP		_	17.40.100		
Golf Course	CUP ¹	CUP	_	CUP ¹ —			
Hiking and Equestrian Trail	P	P	P	P	17.40.210		
Hunting/Fishing Club, Farm, or Facility	A	<u>—A</u>	_	<u>ACUP</u>			
Hunting/Fishing Club, Farm Facilities	<u>CUP</u>	<u>CUP</u>	=	<u>CUP</u>			
Marina, motorized craft	CUP	CUP	_	_			
Marina, non-motorized craft	A	A	_	CUP			
Off-road Vehicle Recreation Area	CUP	CUP	_	_			
Parks: Day Use	P	P	_	CUP			
Nighttime Use	A ²	A		——			
Picnic Area	P	P	P	P			
Private Recreation Area	P^2	P^2	_	<u>P</u> 1—			
Recreational Vehicle Park	_	CUP	_	_	17.40.100		
Resource Protection and Restoration	P	P	P	P			
River Put-in and Take-out	A	<u>A</u> CUP		CUP			
Ski Area	CUP	CUP	_	_	17.40.210		
Snow Play Area	A	A	_	CUP			
Special Events, Temporary	T <u>UP</u>	T <u>UP</u>	_	T <u>UP</u>			

RFL: Recreation Facility-Low RFH: Recreation Facility-High TC: Transportation Corridor OS: Open Space	P Permitted Allowed use (Article 4) A Administrative permit required (17.52.010) TUP Temporary use permit required (17.52.0760) CUP Conditional Use Permit / MUP Minor use permit required (17.52.020) TMA Temporary mobile home permit (17.52.0650) — Use not allowed in zone					
USE TYPE	RFL	RFH	TC	os	Specific Use Regulation	
Stable, commercial	A	A	_	_		
Swimming Pool, public	A ³	A	_			
Tennis Court, public	A ³	A	_	_	17.40.210	
Trail Head Parking or Staging Area	A/CUP	A	A	A/ CUP		
Residential						
Employee Housing: Commercial Caretaker Permanent	<u>A</u> —	A	_	_	17.40.120	
Temporary	<u>TMA</u> —	TMA	_	_		
Commercial						
Automotive and Equipment: Fuel Sales	CUP ⁴²	CUP ⁴²	_	_		
Commercial Recreation: Arcade	_	P	_	_		
Indoor Entertainment	A ²	P	_	_		
Large Amusement Complex	<u> </u>	CUP ³	<u>—</u>			
Outdoor Entertainment	CUP ²	A	<u> </u>	_		
Outdoor Sports and Recreation	A/CUP ²	A	<u>—</u>		17.40.210	
Contractor's Office: On siteOn-site	A	A			- 17.40.190	
Off site Off-site	TUP	TUP				
Lodging Facilities: Dude Ranch	A	_		_	17.40.170	
Health Resort and Retreat Center	A	A	—			
Hotels and Motels		CUP ³				
Retail Sales and Service: Itinerant Sales	A/T <u>UP</u>	A/T <u>UP</u>	=	=		
Food, Beverage & General Merchandise Sales	MUP/ TUP	<u>P/</u> <u>TUP</u>	=	=	17.40.220	
Seasonal Sales	_	A	A	A		

RFL: Recreation Facility-Low RFH: Recreation Facility-High TC: Transportation Corridor OS: Open Space	P Permitted Allowed use (Article 4) A Administrative permit required (17.52.010) TUP Temporary use permit required (17.52.0760) CUP Conditional Use Permit / MUP Minor use permit required (17.52.020) TMA Temporary mobile home permit (17.52.0650) — Use not allowed in zone					
USE TYPE	RFL	RFH	тс	os	Specific Use Regulation	
Specialized Education and Training	_	CUP	_	_	17.40.230	
Industrial						
Storage Yard: Equipment and Material Permanent	_	_	A	_	17.40.320	
Temporary	_	T <u>UP</u>	T <u>UP</u>	_		
Mineral Exploration	A/ CUP	A/ CUP		_	Chapter 17.29	
Mining, Subsurface	CUP	CUP	_	_	Chapter 17.29	
Civic						
Community Services: Minor	CUP ²	CUP	_	_		
Transportation						
Intermodal Facility	_	CUP	P	_		
Parking Lot, Public	_	_	P	_		
Utility and Communication						
Communication Facilities	A/ CUP	A/ CUP	CUP	CUP	17.40.130	
Public Utility Service Facilities: Intensive			CUP	CUP	17.40.250	
Minor	P^2	P	CUP	CUP		
Wind Energy Conversion System	See Tabl	e 17.40.390.1	(WECS Use	e Matrix)	17.40.390	
Notes:					•	

Special Purpose Zone Development Standards 17.25.030

¹ As part of an approved development plan or subdivision.

² Accessory to motorized vehicle recreational uses

³ In Community Regions, only.

4.

⁴Accessory to motorized vehicle recreational uses.

Permitted Allowed uses and associated structures shall comply with the following development standards, in addition to any other applicable requirements of this Title, unless a variance is obtained in compliance with Section 17.52.070 (Variance):

Table 17.25.030 Special Purpose Zone Development Standards

	RFL	RFH	TC	os
Minimum Lot Size	5 acres	20,000 sq. ft.	None	None
Setbacks: (in feet) Front and secondary front	50	50	None30	50
Sides	50	50	None30	50
Rear	50	50	None30	50
Maximum Height (in feet)	35	35	None35	25

Lots that are created for access road, parking areas, common area landscaping and open space purposes are exempt from the area and width standards of the respective zones

CHAPTER 17.26— MEYERS COMMUNITY PLAN (MCP) ZONE

Sections:

Permit

17.26.010 Purpose Zone Established

It is the purpose of the MCP Zone is applied to implement the policies of the Meyers Community Plan by setting forth separate and distinct uses and standards which apply to each of the five areas of the Meyers Community. As noted in the Sections which follow, the permitted allowed uses and development standards may vary for each designated area as a means of implementing the policies of the adopted Meyers Community Plan.

17.26.020 Applicability

The regulations set forth in this Chapter shall apply to the Meyers Community Plan (MCP) Zone. Where applicable, the standards of this Title shall apply. Additionally, the provisions of the Tahoe Regional Planning Agency (TRPA) Code of Ordinances shall apply to all projects within the MCP Zone. Where there is a conflict with the TRPA Ordinances and this Ordinance, the most restrictive standard shall apply.

17.26.030 Zone Designations

In order to differentiate the variable uses and development standards required for each area, the MCP Zone will be designated on the official zone map as follows:

A.	MCP-1	Yanks Station Land Use Use District	
B.	MCP-2	Lake Valley Land Use Use District	
C.	MCP-3	West Meyers Land Use District	
D.	MCP-4	Industrial Tract Land Use Use District	
E.	MCP-5	Upper Truckee River <u>Land Use Use</u> District	

17.26.040 Uses Permitted Allowed by Right or by Conditional Use Permit

- A. The resource management uses of timber, wildlife/fisheries, vegetation protection and watershed improvements are <u>permittedallowed</u> uses in any of the MCP zones as long as such practices are consistent with the Meyers Community Plan.
- B. Tahoe Regional Planning Agency Code of Ordinances, Chapter 18, Section 18.4, *Definition of Uses*, is adopted by reference for the uses listed under Table 17.26.050.

17.26.050 Matrix of Permitted Allowed Uses

Uses are <u>permitted allowed</u> in the following zones subject to the requirements of this Title as designated in Table 17.26.050 below:

Table 17.26.050 Permitted Allowed, Conditional Uses, and Prohibited Uses

Only those uses listed on the following table and otherwise noted in this Section shall be permitted allowed by right or by Conditional Use Permit within the zones specified. The table has the following designations:

"P"	Permitted Allowed use;
"CUP"	—Conditional Use Permit required (17.52.020);
(—)	Use not allowed in zone.

LAND USE USE	MCP-1	MCP-2	MCP-3	MCP-4	MCP-5
Residential	1				
Employee Housing	CUP	CUP	CUP	_	
Multiple Unit Dwelling	CUP	_	CUP	_	
Multiple Person Dwelling (i.e., dormitories, etc.)	CUP	_	_	_	_
Nursing and Personal Care	P	_	_	_	_
Single Family Dwelling	_	CUP	CUP	_	P
Tourist Accommodation					
Time-share units	CUP	_	_	_	_
Bed and Breakfast Facilities	CUP	P	CUP	_	CUP
Hotels/Motels	CUP	_	_	_	
Commercial (Retail)					
Auto/Mobile Homes/Vehicle Dealers	_	_	_	CUP	_
Building Materials/Hardware	P		CUP	P	
Eating and Drinking Places	P	_	P	P	

LAND USE USE	MCP-1	MCP-2	MCP-3	MCP-4	MCP-5
Food and Beverage Sales	P	_	P	CUP	_
Furniture/Home Furnishings/Equipment	P	_	P	CUP	_
General Merchandise Stores	P		P	CUP	_
Mail Order and Vending	CUP	_	CUP	P	_
Nursery	P		CUP	P	_
Outdoor Retail Sales	CUP	CUP	_	CUP	_
Service Stations	CUP		CUP	_	_
Commercial (Entertainment)					
Amusements and Recreation Services	P	CUP	P	_	_
Privately Owned Assembly and Entertainment	CUP	CUP	CUP	_	_
Outdoor Amusements	CUP	CUP	CUP	_	_
Commercial (Services)					
Animal Husbandry Services	P	_	CUP	P	
Broadcasting Studios	P	_	P	P	
Business Support Services	P	_	P	P	_
Contract Construction Services	CUP		_	P	_
Financial Services	P	_	P	CUP	
Health Care Services	P		P	CUP	_
Personal Services	P	P	P	CUP	
Professional Offices	P		P	CUP	_
Repair Services	CUP	_	CUP	P	_
Schools-Business and Vocational	CUP	_	CUP	_	_
Sales Lots		_	_	CUP	
Secondary Storage	CUP ⁽¹⁾	_	_	CUP	_
Auto Repair and Service	CUP	_	_	CUP	_
Laundries and Dry Cleaning		_	CUP	CUP	
Commercial (Light Industrial)					
Food and Kindred Products	CUP	_	CUP	P	_
Fuel and Ice Dealers		_	_	P	_

Article 2

Rev. 10/1/12

LAND USEUSE	MCP-1	MCP-2	MCP-3	MCP-4	MCP-5
Industrial Services	_			CUP	
Printing and Publishing	CUP	_	CUP	P	_
Commercial (Wholesale/Storage)					
Recycling and Scrap	_			CUP	
Small Scale Manufacturing	CUP	_	_	CUP	
Storage Yards	_	_	_	CUP	
Vehicle/Freight Terminals	_	_	_	CUP	_
Vehicle Storage and Parking	CUP	_	CUP	P	_
Warehousing	CUP ⁽¹⁾	_	CUP	P	_
Wholesale and Distribution	CUP	_	CUP	P	_
Public Services (General)					
Churches	CUP	CUP	CUP	_	
Collections Stations	CUP	_	CUP	P	_
Child Day Care Facilities and Preschools	P	P	P	CUP	CUP
Government Offices	P	P	P	CUP	_
Hospitals	CUP	CUP	_	_	_
Local Assembly and Entertainment	CUP	P	CUP	CUP	_
Local Post Office	CUP	CUP	P	_	_
Local Public Health and Safety Facilities	CUP	CUP	CUP	P	CUP
Membership Organizations	P	P	P	_	_
Publicly Owned Assembly and Entertainment	CUP	CUP	CUP	_	_
Public Utility Centers	CUP	CUP	CUP	CUP	_
Regional Public Health and Safety Facilities	CUP	CUP	CUP	CUP	_
Social Service Organizations	P	P	CUP	_	
Schools (K-12)	CUP	_	_	_	_
Cultural Facilities	CUP	P	P	CUP	CUP
Schools/Colleges	CUP				
Public Service (Linear Facilities)					
Pipelines and Power Transmission	CUP	CUP	CUP	CUP	CUP

LAND USE USE	MCP-1	MCP-2	MCP-3	MCP-4	MCP-5
Transit Stations and Terminals	CUP	CUP(2)	P	P	CUP
Transportation Routes	CUP	CUP	CUP	CUP	CUP
Transmission and Receiving Facilities	CUP	CUP	CUP	CUP	CUP
Recreation					
Cross Country Ski Courses	P	P	P	P	CUP
Day Use Areas	P	P	P	_	CUP
Golf Courses		_	_	_	
Group Facilities	_	_	_	_	
Outdoor Recreation Concessions	CUP	P	P	CUP	
Participant Sport Facilities	CUP	CUP	P	CUP	
Recreation Centers	CUP	P	P	_	_
Riding and Hiking Trails	P	P	P	P	CUP
Rural Sports		_	_	CUP	
Snowmobile Courses		_	_	_	
Sport Assembly	CUP	_	_	_	
Visitor Information Center	CUP	CUP	P	_	CUP
Developed Campgrounds					
(1)Applies only to parcels lots on Santa Fe Road.					
(2)Maintenance facilities not allowed within any n	ew transit facilities.				

17.26.060 **Development Standards**

A. The following provisions shall apply in all MCP zones unless a variance is obtained in compliance with Section 17.52.070 (Variance), or a modification is approved by the Advisory Committee for the front yard setback as further described herein.

The following table sets forth the applicable lot area, lot width and setback requirements for each MCP zone. Land coverage, building height, development density, and sign standards are further regulated under the TRPA Code of Ordinances and Appendix B of the Meyers Community Plan.

Table 17.26.060 Meyers Community Plan Development Standards

Commercial/Industrial	MCP-1	MCP-2	MCP-3	MCP-4	MCP-5
Lot Area (Sq. Ft.)	5,000	5,000	5,000	10,000	5,000
Lot Frontage (Ft.)	50	50	50	100	50
Setbacks:					
Front (Ft.)	20^1	20^{1}	20^1	20^{1}	20^{1}
Side (Ft.)	0	0	0	0	0
Rear (Ft.)	0	0	0	10	0
Adjacent to residential	25	25	25	25	25
Residential					
Lot Area (Sq. Ft.)	6,000	6,000	6,000	NA	6,000
Lot Frontage (in feet)	0	60	60	NA	60
Setbacks: (in feet)					
Front	20 ²	20 ²	20^{2}	NA	20 ²
Side	5	5	5	NA	5
Rear	15	15	15	NA	15

Notes:

B. Any new development, additions to existing development, change in use, or exterior modifications to existing development shall be subject to a Design Review Permit in compliance with Section 17.52.030.

¹The front setback may be reduced upon review by the Advisory committee as part of the design review application when such reduction supports the policies of the Meyers Community Area Plan.

² Second story cantilever living space not more than 4 feet into front yard.

CHAPTER 17.27 — COMBINING ZONES

Sections:

17.27.010	Purpose, Intent, and Combining Zones Established; Applicability
17.27.020	Airport Safety (-AA)
17.27.030	Avalanche Hazard (-AV)
17.27.040	Dam Failure Inundation (-DFI)
17.27.050	Design Review - Community (-DC)
17.27.060	Design Review - Historic (-DH)
17.27.070	Design Review - Scenic Corridor (-DS)
17.27.080	Ecological Preserve (-EP)Reserved
17.27.090	Manufactured/Mobile Home Park (-MP)
17.27.100	Airport Noise Contour (-NC)
17.27.110	Platted Lands (-PL)Reserved
17.27.120	Tahoe Basin (-T)

17.27.010 Purpose, Intent, and Combining Zones Established: Applicability

- **A.** Purpose and Intent. The purpose and intent of this Combining Zones described in this Chapter is are established to implement provisions of the General Plan, to regulate certain land useuses, provide for innovative design solutions, and to protect the public health and safety from natural and man-made hazards:
 - 1. Identify areas of the County with specific land use<u>uses</u>, opportunities or restrictions, and to provide additional regulations and incentives to further implement the General Plan, protect the identified resource or land use<u>use</u>, and ensure appropriate development within those areas.
 - 2. Identify those lands which pose a potential threat to the general welfare of the residents of the county and to provide regulations limiting the type and intensity of development within those identified areas in order to protect the public health, safety and welfare of the community. It is the intent of the County to permit economic use of the properties identified as having a public safety constraint while limiting the exposure of persons and property to unnecessary hazards.
 - 3. Establish a review process which will protect and enhance the visual character, design layout, and economic resources of lands, buildings and communities. It is the intent of this Chapter to protect historic buildings and areas, enhance tourism and the economy of the county by preserving the scenic resources along specified routes, and to facilitate the development of design review standards that define and maintain a sense of community identity.
- **B.** Applicability. The Combining Zones identified in The provisions of this Chapter apply to development and <u>land useuses</u> in addition to all other applicable requirements of this Title, including the requirements of the base zone. In the event of a Any conflict

between the provisions of this Chapter and any other provision of this Title, the more restrictive provision shall apply shall be resolved in compliance with the stricter of the provisions.

- **1. Mapping of Combining Zones.** The combining zone is shown by the combining zone symbol being appended as a suffix to the symbol for the base zone. The combining zones are applied to property through the zone change process in compliance with Chapter 17.643 (*Amendments and Rezoning*) and to any specific rezoning requirements of the applicable combining zone.
- **2. Allowed** Land Use Uses, Permit Requirements, Development Standards. Except as may be otherwise provided by this Chapter for a specific combining zone:
 - a. Any <u>land useuse</u> normally allowed in the base zone by this Chapter may be allowed within a combining zone, subject to any additional requirements of the combining zone;
 - b. Development and <u>land useuses</u> within a combining zone <u>shall obtainare</u> <u>subject to</u> the development permits required by this Chapter for the base zone and the combining zone, as applicable, <u>except that where a proposed use requires a similar permit but with a different level of review (Administrative Permit versus Conditional Use Permit), in which case the more stringent permit requirements shall apply; and</u>
 - c. Development and <u>land useuses</u> within a combining zone shall comply with all applicable development standards of the base zone and the combining zone, except as modified by this Chapter.

17.27.020 Airport Safety (-AA) Combining Zone

- **A.** Purpose and Intent. Combining Zone Established. The purpose of tThis Section is to establishes regulations to implement General Plan Policies 6.5.2.2 and 6.8.1.2-through the establishment of regulations intended to:
 - Minimize public exposure to airport-related hazards;
 - Assure that the creation or establishment of structures or placement and growth of trees will not constitute hazards to air navigation;
 - 3. Assure the compatibility of permitted<u>allowed</u> development with anticipated airport noise levels; and
 - 4. Support the economic development of airports within the County.
- **B.** Applicability. The regulations set forth in this Section shall be combined with existing base zones and shall apply to areas designated Airport Safety (—AA), on the zoning

maps. The —AA Combining Zone shall be applied to all lots that encroach into the airport imaginary surfaces, airport safety zones, or within airport areas with a noise exposure level equal to or in excess of 55dB/CNEL as areas identified in the airport comprehensive land useuse and compatibility plan in compliance with General Plan Policy 6.5.2.1. All land useuses and development standards of the base zone shall apply in the combining zone except when they are inconsistent with or modified by the land useuse s and development standards set forth in this Sectionairport comprehensive use and compatibility plan.

C. <u>Airport Comprehensive Use and Compatibility with Airport Comprehensive Plan Land Use Use</u> Plan (CLUPACUCP). New development, development approval, or any expansion of existing uses shall be consistent with the criteria of the <u>land use use</u> compatibility guidelines for safety contained in the applicable airport <u>CLUPACUCP</u>.

The following table is a summary of CLUP provisions. The dash () symbol indicates where the individual CLUP is silent on that particular regulation. Where questions arise, final determinations shall be made based upon provisions in the applicable CLUP, as amended from time to time.

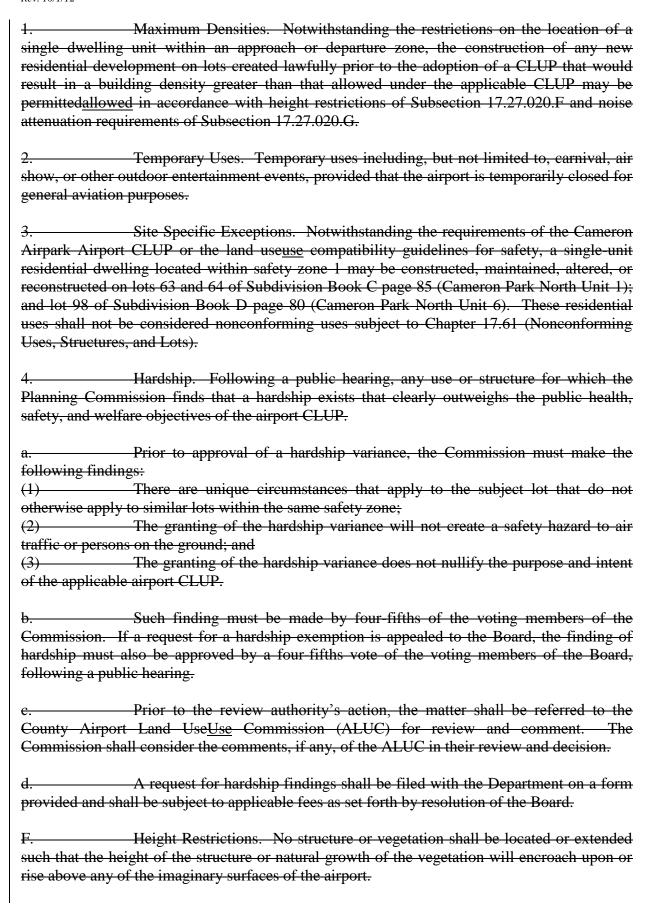
Table 17.27.020.A Summary of Comprehensive Use Plan (CLUP)
Provisions

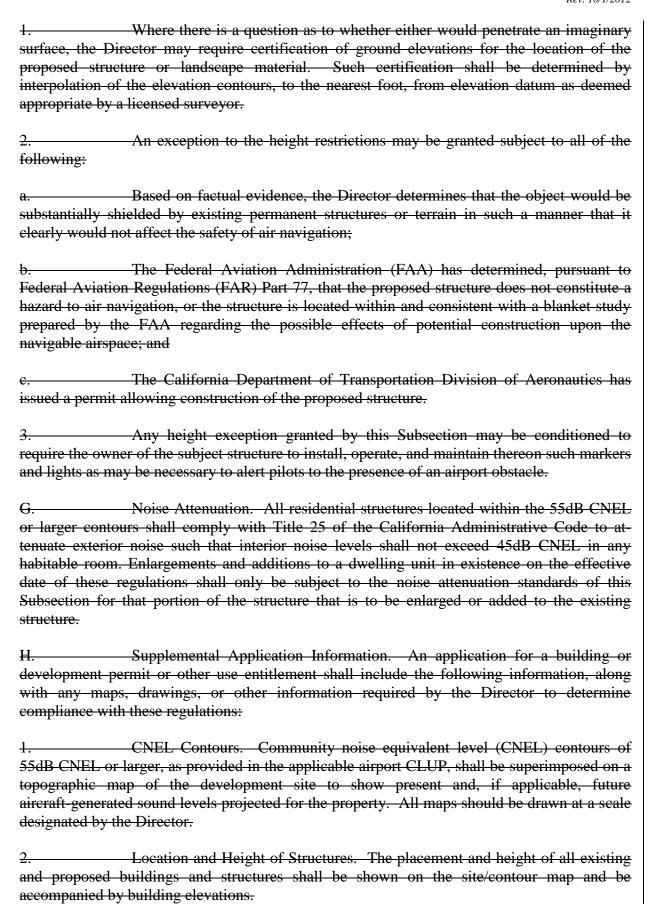
	CLUPS				
REGULATIONS:	Cameron Park	Placerville	Georgetown	Lake Tahoe	
Safety Zone 1:					
— Land UseUses		an assemblage >10		mporary or permanent u	ise
Safety Zone 2:					
— Land Use Uses	No shopping centers, restaurants, schools, factories, hospitals, office complexes, stadiums, ball fields, etc.				
Secondary Dwelling Units (du)	Prohibited	Allowed (subject CA Go caretaker' [**See County red 17.27.020	v. Code), + s unit. quirements under	_	
— Maximum — Occupancy	In C, CPO, CG, and I zones: 25people/acre/day, not to exceed 50 at any one time				,
— Maximum — Density	6 du/acre and 4 du/bldg	1 du/5 acres		2 du/acre + no I density bonus. Employee housir motels/hotels	-

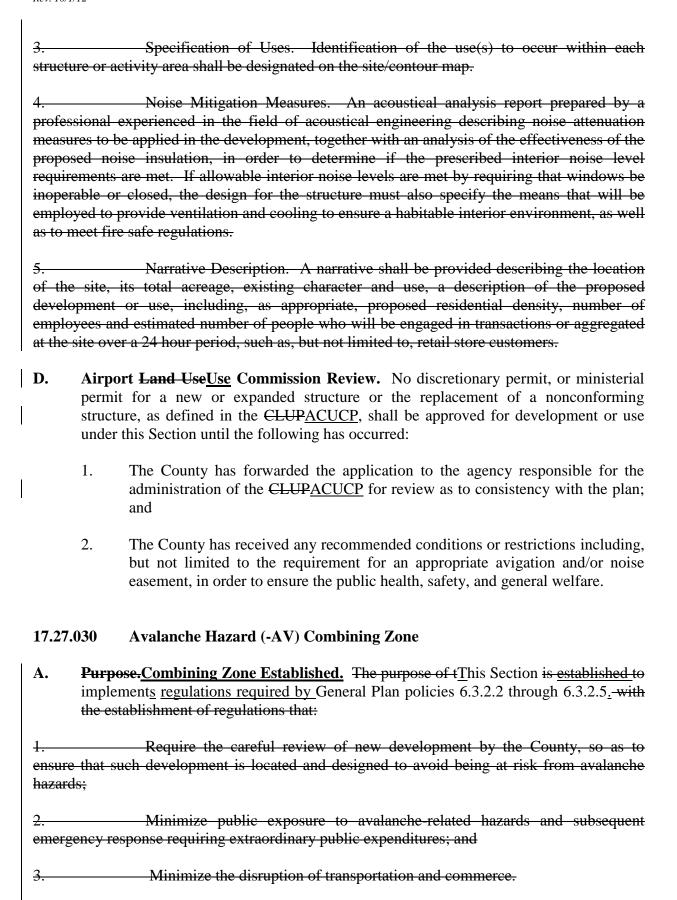
	CLUPS			
REGULATIONS:	Cameron Park	Placerville	Georgetown	Lake Tahoe
				w/kitchens i 10% or more o units = 15du/acre, in <10% of units = 40du/acre
Alterations/a dditions	Allowed, along w/ developm ent of single residentia l lots created prior to CLUP	Limited to 200sf max addition		Allowed, along we development of single residential lot ereated prior to CLUP
Safety Zone 3				
— Land UseUses	No schools (subject to the Dept. of Education) or stadiums;			ities, auditoriums, conce aters, concert shells c
— Community Care — Facility	No more than 6 per	sons under care.		
55 60dB CNEL	Noise insulation sta	endards applied to	new construction.	
60 65db CNEL	Subdivision/parcel	maps/new constru	etion:	Residential development, only:
	Noise insulation, buyer notification program, possible Avig&Noise easement.			
65db CNEL	Residential development: Buyer notification program + possible Avig&Noise easement; Subdivision/parcel maps prohibited			
Split Safety Zones	Uses and densities to conform to each separate zone.			
Nonconforming uses	Must conform to CLUP if substantial damage is >50%. Nonconforming uses shall be consistent with Chapter 17.61 (Nonconforming Uses, Structures, and Lots)			
Compatibility review by	All Safety Zones: Discretionary approvals and permits + the following:			

	CLUPS			1
REGULATIONS:	Cameron Park	Placerville	Georgetown	Lake Tahoe
Airport Land UseUse Commission (ALUC)	65CNEL: all constr	ruction permits.	_	60CNEL: rezones, CUPs, variances and all construction permits except detached single- residential du's.

D. Promoned Uses and	Development. In addition to the uses specified by the
	for safety, the following uses and development are g Zones, as identified in each airport CLUP as follows:
promoted within the AA Combining	g Zones, as identified in each airport CLOP as follows.
1. Within and below the	e designated periphery of safety zones 1, 2, and 3:
mistaken for airport lights or any source	ts or glare, including any non airport light that may be ce of glare including sunlight reflection directed towards tial straight climb following takeoff or in a straight final
b. Any significant sour use;	ece of smoke, whether from a permanent or temporary
	allations such as above-ground oil, gas or chemical for non-commercial, private residential or agricultural
d. Any source of electromagnetic descriptions or navigational signal	etrical and electronic interference that disrupts radio
e. Any land use <u>use</u> the increase the risk of collision.	at attracts concentrations of birds to levels that would
2. Within safety zone 1 an assemblage of more than 10 persons	, any use, whether temporary or permanent, resulting in s per acre at any time.
3. Within safety zones 17.40.300 (Secondary Dwellings).	1 and 2, secondary dwellings as provided in Section
	nd use <u>use</u> compatibilities under Subsection 17.27.020.C 7.020.D shall not apply to the following:







- B. Intent. The intent of this combining zone is to advise the public about areas subject to avalanche hazard and to reduce the risk to development or human activities in these areas. Nothing in these regulations is intended to prohibit the development of any lot, with the exception of any future subdivision in the area around Fallen Leaf Lake (Policy 6.3.2.2), provided proper design and construction practices are undertaken to safeguard against potential avalanches.
- **BC.** Applicability. These regulations shall be combined with existing base zones and shall apply to areas designated on the zoning maps as -AV, Avalanche Hazard, signifying lands that have an avalanche potential as identified in compliance with Subsection E. Nothing in these regulations is intended to prohibit the development of any lot, with the exception of any future subdivision in the area around Fallen Leaf Lake (Policy 6.3.2.2), provided proper design and construction practices are undertaken to safeguard against potential avalanches.
- **<u>CP</u>**. **Exemptions.** The following activities shall be exempt from the requirements of this section:
 - 1. Any agricultural use that does not involve a building.
 - 2. Alterations, additions or improvements to an existing structure that do not meet the definition of a "substantial improvement".
- **<u>D</u>E.** Avalanche Hazard Areas Identified. The Board shall designate, upon recommendation by the Planning Commission, those lands identified as having an avalanche potential based on approved studies that designate a minimum probability of occurrence greater than 1 in 100 (one percent) per year, or where avalanche damage is documented. Those lands shall be identified on an Avalanche Hazard Map based on hazard severity, as follows:
 - 1. **High Hazard (Red) Zones.** Areas in which an avalanche can produce impact pressures of 600 lbs/ft² or more on flat, rigid surfaces normal to the avalanche flow, or that have return periods of less than ten years, or a combination of both. Avalanches in the red zone are designated by "R" on the Avalanche Hazard Map.
 - 2. Moderate Hazard (Blue) Zones. Areas in which an avalanche can produce impact pressures of less than 600 lbs/ft² or more on flat, rigid surfaces normal to the avalanche flow and have return periods between ten and 100 years. Both of the above conditions must be satisfied or the area is classified as a red zone. Avalanches in the blue zone are designated by "B" on the Avalanche Hazard Map.
- **EF.** Development in Avalanche Hazard Zones.
 - 1. Red Zone Development Requirements.

- a. Residential development shall not be permitted by right, but will require a Conditional Use Permit subject to the requirements of Subsection H. because avalanche pressure potentials are beyond the practical design limits of most residential structures, avalanche frequency is high, and detached structural protection is difficult or impossible to build within this zone.
- b. Any development that concentrates human activity, (such as ski-lift terminals, ticket areas, parking lots, trail heads, skating ponds, and public buildings) shall require a Conditional Use Permit <u>subject to the requirements of Subsection H.</u>because even though structural protection of some facilities might be feasible, people standing or working outside of these facilities could be exposed to avalanches.
- c. Private road construction will require a Conditional Use Permit subject to the requirements under Subsection H. Roadways through some red zones might be acceptable may be allowed based on the frequency of avalanches in the specific area of proposed development.
- d. Utilities shall be placed underground when feasible.

2. Blue Zone Development Requirements.

- a. Construction of private buildings mayshall be allowed by right, but only ifprovided that the structure is reinforced or protected for design avalanche loads.
- b. Construction of public buildings shall require a Conditional Use Permit as provided in Subsection H. because of the potential for a greater concentration of people in and around them.
- c. Other public facilities such as parking lots and ski-lift terminals shall be located near the outer limits of the blue zone, and the area must be posted as potentially hazardous.
- d. Road construction is allowed by right.
- e. Utilities shall be placed underground when feasible.
- **<u>FG.</u>** Construction Standards within Avalanche Hazard Zones. The requirements of this Subsection shall apply to any building permit for new construction, reconstruction, or other improvements that meet the definition of a "substantial improvement" when located within the Avalanche Hazard combining zone.
 - 1. Prior to issuance of a building permit, the plans shall be certified by an architect or civil engineer who is licensed in the state of California, that the structure is designed to withstand the avalanche forces that it will be subjected to.

2. A Conditional Use Permit is required for structural avalanche control in the blue zone when the design avalanche cannot be completely avoided. Structural avalanche control can take the form of direct-protection structures, deflecting structures, retarding mounds, catching dams, or other forms that meet the certification requirements in Paragraph G.1, above.

GH. Discretionary Permit Requirements.

- 1. Prior to the approval of any discretionary permit, the applicant shall submit a study prepared by a certified engineering geologist, licensed civil engineer (as to soils engineering), or recognized avalanche expert approved by the Director as appropriate, that identifies at a minimum the location, potential frequency, impact pressure, and return period of a potential avalanche.
- 2. No new lots or increase in General Plan <u>land useuse</u> or zoning density or intensity may be <u>permitted allowed</u> within the red zone.
- 3. Subdivision lots may be created immediately adjoining adjacent to both the red and blue zones, including the clustering of lots, except that no density bonuses allowed under Chapter 17.28 [Planned Development (-PD) Combining Zone] shall be granted for land set aside for avalanche hazard protection.
- 4. Land within the red and blue zones may be utilized for density transfers, as part of development plans that are located in more urbanized areas outside of and not adjoining adjacent to the avalanche hazard zones.
- **HI.** Notice Requirements. Each owner of real property containing any structure or building within the Avalanche Hazard Combining Zone shall post the following notice at a prominent location within the main winter entry area of such structure or building. Such notice may be augmented by the owner to include whether the property is in a red (high) or blue (moderate) hazard zone, as long as this information is consistent with the official records retained by the County.

NOTICE TO OCCUPANT

- 1. This building is located within a Potential Avalanche Hazard Area.
- 2. Avalanche control work is carried out in some areas. Explosives are commonly used for this purpose. You may receive special advisories or instructions from avalanche control personnel during periods when such control work is being performed.
- 3. During times of severe snow storms or other weather conditions which may produce high avalanche hazards, authorities may attempt to contact property owners to advise them of current conditions in avalanche zones. You must stay informed of weather conditions and rely ultimately on your own judgment.
- 4. Tune to local radio stations on your home or car radio for information.
- 5. For location information concerning avalanche control or local road closures, you may call:

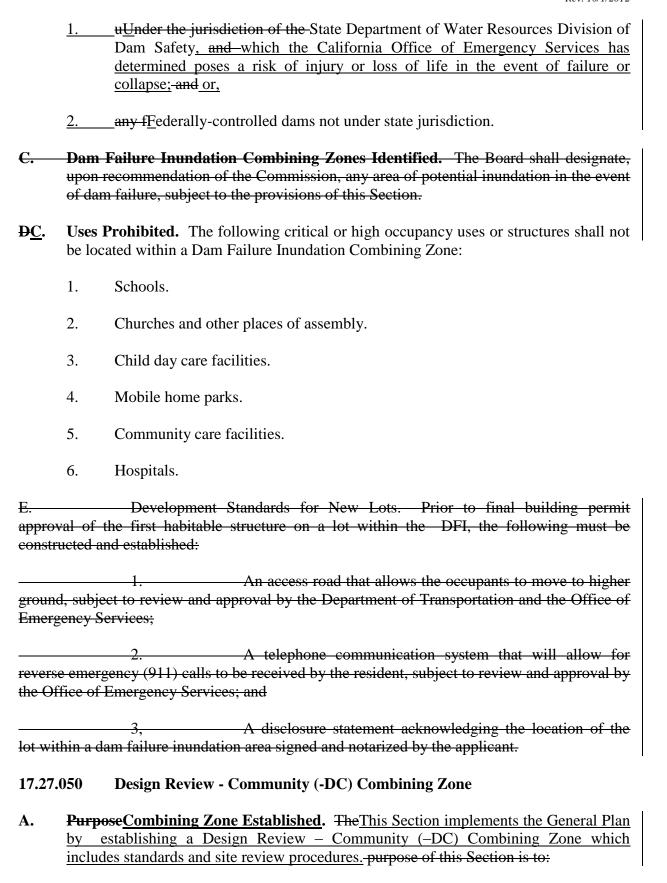
Office of Emergency Services

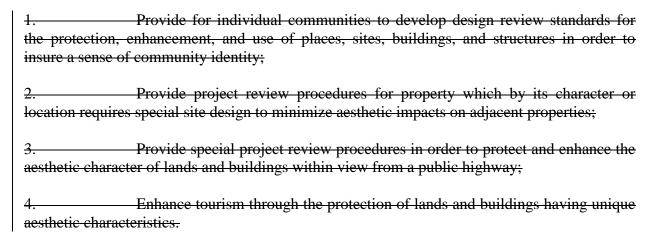
Local Fire Department Sheriff's Office

- **IJ. Notice to Tenants and Purchasers.** All persons who sell, rent, lease, or sublet any structure or building within an Avalanche Hazard Combining Zone, either as an owner, agent of such owner, or real estate salesperson or broker representing such owner, shall provide:
 - 1. A copy of the notice specified by Subsection I to each tenant prior to occupancy.
 - 2. Full disclosure of the information contained in the notice specified by Subsection I to any prospective buyer prior to sale of the property.
- **JK. Violations Penalty.** In addition to the regulations under Section 17.67.0540 (Code Enforcement: <u>Abatement of Nuisance and Penalty</u> for Violation), penalties for violations of the provisions of this Section may include:
 - 1. Making null, void, and unenforceable any agreement by an owner to sell, rent, lease, or sublet any structure within an avalanche hazard area; and/or
 - 2. Assuming liability for damages in the manner provided by law.
- **KL. Disclaimer.** Because avalanches occur naturally and unpredictably, the location of the Avalanche Hazard Combining Zone is based on limited scientific evidence and is not definitive. There is no intent to imply that compliance with the requirements of this Section will fully protect property from avalanche danger, nor is it implied that property located outside of the Avalanche Hazard Combining Zone boundaries are free from avalanche danger.

17.27.040 Dam Failure Inundation (-DFI) Combining Zone

- A. Purpose and Intent. Combining Zone Established. The purpose of tThis Section is to implements General Plan Policy 6.4.2.1 in order to advise people of the potential hazard in the event of dam failure. The intent of this Section is and to protect public health, and safety, and welfare by establishing regulations that minimize public exposure to such hazards, ereated as a result of dam failure, disruption of commerce, and public and private losses resulting in extraordinary public expenditures. Nothing in this Section is intended to preclude the development of any lot.
- **B.** Applicability. The regulations in the Dam Failure Inundation Combining Zone (DFI) his Section shall be combined with existing base zones and shall be designated by the Board as Dam Failure Inundation Combining Zones (DFI) on the zone maps. The designation shall apply to lands that are located within identified areas susceptible to flooding in the event of the failure or collapse of a dam within the following jurisdictions:





- **B.** Applicability. This Section shall apply to all areas designated Design Review-Community Combining Zone (-DC) that are either—adjacent to andor visible from designated State Scenic Highway corridors, highways, located within the Missouri Flat Road Corridor, or located within community design review areas established by the Board. No area shall be designated with the –DC Combining Zone until such time as design standards have been adopted by the Board. The following list identifies the current designated community design review areas:
 - 1. Cameron Park
 - El Dorado Hills
 - 3. Pollock Pines
 - 4. Meyers Community Plan

The requirements of this Section shall be combined with the provisions of the base zone as designated on the zoning map.

- **C. Design Review Permit Application.** Prior to development of any multi-unit residential, commercial, mixed-use, or industrial zoned property within a -DC Combining Zone, a Design Review Permit application shall be processed in compliance with 17.52.030.
 - 1. The requirements for a <u>Design Review permit</u> as set forth by this Subsection are meant to be in addition to, and not a substitute for, the requirements pertaining to building permits.
 - 2. If the development requires another discretionary permit, such as a Conditional Use or Development Plan Permit, said discretionary permit will satisfy the Design Review Permit requirement.
- **D. Exemptions.** With the exception of the Meyers Community Plan Design Review Area (Subsection E), the following structures shall be exempt from the design review process required in this Section, but must still comply with all other applicable provisions of this Title and adopted community design guidelines and standards:

- 1. Structures and site development within a research and development zone that is combined with a -DC designation, if said base zone has been expanded to include architectural style and site design requirements which are more specific in nature and satisfy the intent of the design review concept;
- 2. Wall signs;
- 3. Change in text on existing signs;
- 4. Internal changes within an existing structure, including changes in the use of the existing structure, where no external changes or alterations are proposed;
- 5. Minor additions to existing structures wherein the total floor area increase is ten percent or less, and where compliance to the appearance of the existing structure is demonstrated, providing the existing structure has been reviewed and approved under a previous Design Review Permit or other discretionary application;
- 6. Fencing;
- 7. Detached single-unit residences and accessory structures; and
- 8. Structures accessory to temporary uses in compliance with Section 17.52.060 (Temporary Use Permit)-; and
- 9. Modifications to bring a structure into conformance with the Americans with Disabilities Act.

E. Meyers Community Plan Design Review Exemptions and Requirements.

- 1. Any new development or additions and modifications to existing development on properties designated -DC on the Zoning Map within the Meyers Community Plan, shall be processed as a Design Review Permit. All design review applications shall be subject to applicable zone provisions and to the Meyers Community Plan Design Guidelines as noted within Appendix A of the Meyers Community Plan. The following activities, however, are exempt from the design review process:
 - a. Internal changes within an existing structure where no external changes or alterations are proposed;
 - b. Change in text on existing signs;
 - c. Those activities listed as being "exempt" or "qualified exempt" in Chapters 4 and 26 of the TRPA Code of Ordinances;
 - d. Modifications to bring a structure into conformance with the Americans with Disabilities Act:

- e. Fencing six feet or less in height if not located in a front yard setback.
- 2. The following minor applications are also exempt from the procedures provided in this Subsection, but are subject to applicable zone regulations and the Design Guidelines as noted in Appendix A of the Meyers Community Plan, and shall be reviewed and approved, conditionally approved, or denied by the Department based on those provisions:
 - a. Wall signs;
 - b. Internal changes within an existing structure where such changes require additional parking;
 - c. Fencing greater than six feet in height;
 - d. Freestanding and monument signs;
 - e. Minor increases to existing floor area that do not exceed five percent of the existing floor area or 500 square feet, whichever is less; and
 - f. Those projects which are located within a -DC Combining Zone but are located on lots which do not have frontage on either U.S. Highway 50 or State Route 89, or are so situated on the site that the project will not be visible from either highway.
- 3. All activities subject to this Subsection, which are not exempt as noted therein, shall be processed as a Design Review Permit in compliance with this Section. The Department shall review the application for compliance with the Design Guidelines for Meyers Community Plan and applicable zone regulations, and shall forward recommendations to the Commission. The Commission shall approve, conditionally approve, or deny the application based on the Design Guidelines and applicable zone regulations.

F. Establishment of Community Design Review Areas and Standards.

- 1. The Board, following consideration by the Commission, may establish new community design review areas upon making the following findings:
 - a. It is the desire of the majority of residents in the affected community to impose such restrictions and standards; and
 - b. The establishment of a community design review area would enhance the character of the community by establishing a community identity that would protect property values while promoting economic development.

- 2. Upon creation of a new community design review area, the Board shall adopt by resolution the boundaries of the area, and shall designate the members of the design review committee, and those guidelines and standards that shall delineate the procedural requirements for design review in the community for which it is adopted.
- 3. The following procedures shall be followed in adopting community design guidelines and standards for both existing and newly created design review areas:
 - a. The local authority within the design review committee designated by the Board, area, whether an advisory committee, community service district, or some other entity recognized by the County, shall draft a document containing design guidelines and standards based on their establishment of a community identity through public outreach and consensus, and shall submit said draft to the Director. The design guidelines and standards shall be objective and measurable, rather than subjective and vague.
 - b. The Director shall review the draft community design guidelines and standards, and provide comments as to its consistency with the standards and findings provided in this Section, as well as its overall utility and effectiveness. The draft community design guidelines and standards shall be revised by the Department to incorporate those comments.
 - c. The Commission shall hold a hearing to review the draft community design guidelines and standards and shall transmit its action to the Board in the form of a written recommendation.
 - d. The Board shall hold a hearing to review and adopt the community design guidelines and standards.
 - (1) This hearing may be held in conjunction with the adoption of the respective community design review area.
 - (2) The manner of adoption of the community design guidelines and standards (i.e., by ordinance or resolution) shall be at the discretion of the Board.
 - e. Adoption of the community design guidelines and standards constitutes a directive to the Department for their application—use in reviewing projects located in the specific community design review area. However, adoption does not constitute a granting of any authority to any local design review committee not otherwise granted formal authority by the Board in compliance with Section 17.60.070 (Community Design Review Advisory Committees).
- 4. Until such time as new design guidelines and standards are adopted in compliance with Paragraph 3 above, design review of projects located within the Cameron Park and El Dorado Hills community design review areas shall

utilize the guidelines set forth in the Community or Historic Design Guides where applicable, adopted by the Board on April 13, 1982. Projects located within the Missouri Flat Road Corridor shall utilize the guidelines set forth in the Missouri Flat Design Guidelines adopted by the Board on June 3, 2008. Projects located in the Pollock Pines design review area shall utilize the guidelines set forth in the Sierra Design Guide, adopted by the Board on October 26, 1982.

17.27.060 Design Review - Historic (-DH) Combining Zone

A. Purpose and IntentCombining Zone Established. The purpose of tThis Section establishes a Design Review – Historic (–DH) Combining Zone is to identify and protect historic structures, sites, and districts, and establishes procedures and regulations for the review of projects that may affect such resources.; preserve the historic character of existing communities in order to establish a sense of permanence; provide instructional opportunities and aesthetic connections to the past; and enhance economic benefits through increased property values and tourism related attractions and industries.

The intent of this Section to establish procedures and regulations for the review of projects that may affect important historical resources in the County in order to protect and preserve such sites for future generations.B. Establishment Designation of Design Review - Historic (-DH) Combining Zones.

1.	Following consideration by the Planning Commission, the Board may
	establishdesignate a -DH Combining Zone upon determining that it is
	consistent with General Plan Objective 7.5.2 (Maintenance of the Visual
	Integrity of Historic Resources). making any one of the following findings:
	a. The area contains a concentration of architecturally and/or
	historically important buildings;
	b. The area exemplifies or reflects valued elements of the
	County's cultural, agricultural, social, economic, political, aesthetic, religious,
	ethnic, architectural, engineering, archaeological, or geological history;
	cumic, aremicecura, engineering, aremice oregions, or georegical mistory,
	c. The area embodies distinguishing characteristics of an
	architectural style, type, period, or method of construction, or is a valuable
	example of the use of indigenous materials or craftsmanship
	example of the use of margenous materials of cratismanship
	d. The area represents an important natural feature or design
	element that provides a visual point of reference to members of the community;
	of
	OI
	e. The area is the site of an important historic event or is
	associated with events that have made a meaningful contribution to the nation,
	state, or community.

2. The boundaries of each –DH zone shall be specifically identified at the time of its creation. Said boundaries may be amended by a zone change in compliance with Chapter 17.63 (Amendments and Zone Changes).

C. Development Requirements within –DH Combining Zones.

- 1. Development on multi-unit residential, commercial, or industrial zoned property within the –DH Combining Zone shall be reviewed for consistency with standards adopted under Subsection D by Design Review Permit (17.52.030). If the development requires another discretionary permit, such as a Conditional Use or Development Plan Permit, said discretionary permit will satisfy the Design Review Permit requirement. For discretionary projects requiring public hearing, staff shall make a recommendation to the review authority based on the determination of consistency.
- 2. Prior to issuance of a building permit for single-unit residential development, consistency with design and development standards under Subsection D shall be determined by Administrative Permit (17.52.010) subject to the guidelines and standards adopted for the specific –DH Combining Zone in which the development is located.
- **D.** Adoption of Historic Design Guidelines. The Board shall adopt, by resolution, guidelines and standards that shall delineate the requirements for design review within each historic district. Until such time as design guidelines and standards are adopted, the Historic Design Guides adopted by the Board on April 13, 1982 shall be applied.

17.27.070 Design Review — Scenic Corridor (-DS) Combining Zone Reserved

17.27.080 *Reserved*

17.27.080 Ecological Preserve (-EP) Combining Zone

- A. Purpose. The purpose of this Section is to implement the Ecological Preserve Mitigation and In Lieu Fee Ordinance and Fee Resolution (Ord. 4500) (See Chapter 17.71: Ecological Preserve Fee) establishing an integrated method of protecting federally and state listed plant species as required by the General Plan, the California Environmental Quality Act, the Federal Endangered Species Act, and the California Endangered Species Act. Further, this Section is intended to identify and provide standards for lands for which fee title or conservation easements are acquired by the County to implement the Oak Woodland Management Plan and the Integrated Natural Resources Management Plan, or other regulation or program that provides conservation of the County's natural resources, as may be adopted by the Board and amended from time to time.
- **B.** Applicability. The provisions of this Section shall apply to all areas designated Ecological Preserve (EP) on the official Zoning Map. All base zone land useuses and development standards shall apply in the EP Combining Zone, except as set forth in this Section.

C. Definitions

Gabbro Soils Rare Plant Ecological Preserve. Lands within an Ecological Preserve established for the purpose of protecting gabbro soils, as shown on maps on file in the Department, adopted by Ordinance 4500. This may also be referred to as the Gabbro Soils Preserve.

Rare Plant Off Site Mitigation Program. Acquiring and restoring rare plant habitat through the purchase of fee interests or conservation easements of land within a designated Ecological Preserve. Acquisition and Restoration of rare plant habitat must be equal to 1.5 times the number of acres developed. Off site mitigation must be conducted according to guidelines established by the county and will be subject to review by representatives of the U.S. Fish and Wildlife Service (USFWS) and State Department of Fish and Game (DFG). The land or development rights purchased must be dedicated to a specified resource protection agency such as the Bureau of Land Management (BLM), DFG, or a designee of the agency.

- **D.** Gabbro Soils Preserve. Development within a Gabbro Soils Preserve will address mitigation of impacts to rare plants on an individual, on site basis. Within a Gabbro Soils Preserve, on site mitigation is strongly encouraged. Developments within a Gabbro Soils Preserve shall mitigate impacts by exercising one of the following three options:
 - Set aside a part of the property and dedicate a perpetual conservation easement for habitat protection;
 - 2. On properties greater than five acres in area, cluster development in the least environmentally sensitive portion of the property according to the Implementation Strategy adopted by the County in March 1993 and receive, in

- appropriate cases, a density bonus in return for dedication of a perpetual conservation easement over the remainder of the property; or
- 3. Provide an independent mitigation plan that meets CEQA requirements, such as the purpose of long term protection of an amount of habitat in the same Ecological Preserve and as close to the development site as feasible, equal to at least 1.5 times the acreage developed.

17.27.090 Mobile/Manufactured Home Parks (-MP) Combining Zone

- A. Purpose Combining Zone Established. The purpose of the Mobile/Manufactured Home Park (-MP) Combining Zone is established to provide consistent standards for mobile/manufactured home parks, hereinafter referred to as "mobile home park(s)"., in order to provide affordable housing opportunities, protect environmental and natural resources, and locate such communities in specific residential areas in order to be compatible with the surrounding land uses.
- **B. Applicability.** The following standards shall apply to new mobile home parks or proposed revisions to an existing mobile home park, where <u>permitted allowed</u> in the use matrices for the zones.
- C. Compliance with State Law. All mobile home parks shall comply with the minimum standards of the Mobile Home Parks Act (Health and Safety Code 18200 et seq.) and the applicable Mobile Home Parks Regulations adopted by the Department of Housing and Community Development (Code of Regulations, Title 25) to include, but not be limited to lot size and setback standards, infrastructure requirements, operations, maintenance, and inspections within a mobile home park.
- **D.** Development Standards. New mobile home parks shall comply with the standards found in the site planning and design manual. As a part of the permit review, sufficient data shall be provided to the County to ensure compliance with the following standards:
- 1. Minimum Size. TenFive acres.
- 2. Density. Maximum overall density shall be consistent with the General Plan land useuse designation and zone standards. Density bonuses can be allowed subject to the requirements provided under Chapter 17.32 (Affordable Housing Requirements and Incentives).
- **3. Fencing.** Where the mobile home park frontsabuts a public road, a solid fence or wall shall be installed a minimum of 30 feet from at the edge of right of way, unless a greater distance is required to ensure adequate sight distance along the public roadway. The wall shall stand no less than six feet in height.
- 4. Access. Mobile home park access roads shall have clear and unobstructed access to a public roadway. There shall be no direct access from an individual mobile home space to a public roadway. If the number of mobile home spaces within a mobile home park

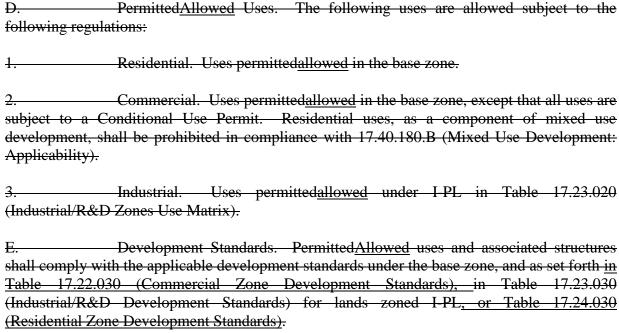
exceeds 24, a minimum of two points of vehicular access to a public roadway shall be provided.

- **5. Parking.** The mobile home park shall provide off street parking spaces for each mobile home unit and guest parking in accordance with Chapter 17.36 (Parking and Loading).
- 6. Signs. Mobile home park entrance signs, identifying name and address only, shall be limited to one monument sign at each access from a public roadway, to a maximum of two signs. Double sided signs shall count as one sign. Additional requirements shall conform to the following:
- a. Size. Each entrance monument sign shall stand no higher than five feet from underlying finish grade including the base platform or pedestal. Each sign area shall not exceed 32 square feet per display face, defined as the single area of the surface that encloses all letter and symbols.
- b. Location. Signs may be located in the 30 foot front setback, providing they do not constitute a hazard to pedestrians or vehicular traffic, do not conceal from view any public sign or traffic signal, do not block the required cross visibility area at any access road or intersection for safe vehicular movement, and are not located on nor extend onto or project over public right of way without having first obtained an encroachment permit from the Department of Transportation.
- e. Aesthetics. Each sign shall be designed to be compatible with the overall park theme, and shall be constructed of material that conforms and is complementary to the surrounding landscape and physical environment.
- d. Lighting. Signs may be internally illuminated providing the background is darker than the text and numbers. Backlit, top-mounted or ground lighting may be allowed subject to compliance with Section 17.35 (Outdoor Lighting).
- 7. Drainage. A drainage plan shall be required demonstrating how surface runoff will be controlled. Said plan shall be prepared by an appropriately licensed professional and shall show all on site and off site improvements or facilities that will be necessary to control runoff, with necessary calculations of flow, velocity, or other data as may be required by the County for review of the plan.
- 8. Water Supply and Sewage Disposal. If public sewer and/or water supply are proposed, a will-serve letter or similar document from the water or sewer purveyor shall be provided indicating that sufficient supply and/or treatment capacity, and adequate lines are available or will be made available to serve the project. If wells and/or septic systems are proposed, sufficient well data, percolation tests, and other data as required by the County Environmental Health Division shall be provided to determine that adequate water supply and/or septic capability is available to serve the project.
- 9. Commercial Use. The construction of a structure within the mobile home park that is under the ownership or control of the park and can provide commercial use to the public shall be reviewed by the County for potential impacts on local services under a

Conditional Use Permit. Examples of this type of use would include but not be limited to a dining room or bingo hall that is open to the public.

17.27.100 <u>Airport Noise Contour (-NC)</u> Reserved

17.27.110	— Platted Lands (PL) Combining Zone
is to identify commercial or commercial and designations the state of the commercial and the signations of the commercial and the commercial are signations.	Purpose and Intent. The purpose of the Platted Lands (-PL) Combining Zone isolated areas in the Rural Regions of existing, contiguous, smaller lots, and industrial sites where the existing residential density level of the lots or the industrial use of the land would not otherwise conform to the land useuse nat are consistent with the Rural Region Planning Concept Area because of straints and/or the existence of important natural resources. (General Plan and 2.2.2.3)
Zone within th located in clo	The intent of this Section is to permit continued use and enjoyment of said mit their expansion into the areas in which they are located. The PL Combining the Rural Regions is intended to provide areas for resource-based industrial uses are proximity to the resource itself, such as agriculture, timber resource neral extraction, or other resource utilization.
В.	Applicability.
	Residential. The -PL designation shall be combined with a residential zone tive of the typical lot size located within the Platted Lands boundaries.
	Commercial. The PL designation may be applied to lands either historically oped for commercial use, and that are designated Commercial under the General
3. zoned Industria	Industrial. The PL designation shall be combined with those lands currently
C.	— Regulations.
1. precedent to ex	The existence of the PL Combining Zone cannot be used as a criteria or spand or establish new incompatible land useuses.
2. include additio	The PL Combining Zone boundaries shall not be modified or expanded to nal lots.
3.	Subdivision of lots within the PL Combining Zone shall be prohibited.



- 17.27.120 Tahoe Basin (-T) Combining Zone
- **A.** Purpose and Intent Combining Zone Established. The purpose of the Tahoe Basin (-T) Combining Zone is to identify identifies those lands under the jurisdiction of both the County and the Tahoe Regional Planning Agency (TRPA), and to provides for the coordinate coordination of planning and permitting activities between both agencies.
- **B.** Applicability. The Tahoe Basin Combining Zone (-T) shall apply to all lands within the Lake Tahoe drainage basin, except for those zoned Meyers Community Plan (MCP).
- **C. Development Review.** In addition to the standards required under the base zone, all land useuse and development shall be subject to any additional permitting requirements, development standards, and regulations adopted by the TRPA Plan Area Statement and other TRPA regulations, as amended from time to time.
- **D. Development Standards.** The following development standards in Table 17.27.120.A shall supersede the development standards of the base zone for all lots within the -T Combining Zone. Where a dash (—) is designated, the standard shall comply with the base zone.

Table 17.27.120.A Tahoe Basin Combining Zone Development Standards

Development Attribute	RM	R1	R1A	RE	TPZ	СС	I
Min. Lot Width	60 ft, only	_	_	_		_	_
Setbacks	2 nd floor cantilevered living space can extend 4 ft into the front yard. No zero lot lines for common walls.	2 nd floor cantilevered living space can extend 4 <u>4</u> ft into the front yard.	Residential: Front = 20ft Side = 10ft Rear = 30ft 2 nd floor cantilevered living space can extend 4 ft into the front yard.	Residential: Front = 20ft Side = 10ft Rear = 30ft	_		
Parking ¹		Requirements under Table 17.35.04 <u>3</u> 0.1 may be in tandem.					
Lot Coverage	Subject to: Bailey <u>Land Use Use</u> Scoring System (Development prior to 7/1/87); or Individual Parcel Evaluating System (IPES)						
Max. Height	25 feet at natural grade.						
NOTES: Subject to Chapter 17.35 (Parking and Loading), except where noted.							

CHAPTER 17.28 — PLANNED DEVELOPMENT (-PD) COMBINING ZONE

Sections:

17.28.010	Purpose Planned Development (-PD) Combining Zone Established
17.28.020	Applicability
17.28.030	Combination with Other Zones
17.28.040	Zone Change and Development Plan Requirements
17.28.050	Residential Development Requirements
17.28.060	Residential Density Bonuses for On Site On-site Open Space Dedication
17.28.070	Condominium Conversions

17.28.010 Purpose Planned Development (-PD) Combining Zone Established

The purpose of the Planned Development (–PD) Combining Zone implements the General Plan by providing innovative planning and development techniques that allow the use of flexible development standards; provide for a combination of different land uses which are complimentary, but may not in all aspects conform to the existing zoning regulations; allow clustering of intensive land uses to minimize impacts on various natural resources; avoid cultural resources where feasible; promote more efficient utilization of land; reflect the character, identity and scale of local communities; protect suitable land for agricultural uses; and minimize use compatibility issues and environmental impacts.is to:

1. Provide for innovative planning and development techniques that encourage balanced growth while reflecting the character, identity, and scale of the local communities;
2. Allow for flexibility of development through density bonuses and flexible development standards in order to create a wider range of housing options for all income levels to better meet the County's objectives in providing affordable housing;
3. Cluster intensive land use <u>use</u> s to conserve natural, cultural, and scenic resources while providing dedicated open space to promote more efficient utilization of land;
4. Regulate condominium development and condominium conversions;
5. Provide a method to regulate development to minimize potential land useuse compatibility issues and environmental impacts.

17.28.020 Applicability

The provisions of this Chapter shall apply to the following:

A. Lands zoned or required by the General Plan to be zoned with the Planned Development (–PD) Combining Zone;

- B. All <u>newly constructed</u> residential and non-residential condominium projects <u>when</u> <u>design standards and Condominium Plans are not available</u>, whether newly constructed or a conversion of existing development, in compliance with Section 17.28.070.
- C. Mixed Use Development in compliance with Section 17.40.180.

17.28.030 Combination with Other Zones

- A. The –PD Combining Zone shall—may only be added to a base zone through a zone change application in compliance with Chapter 17.63 (Amendments and Zone Changes).
- B. <u>Residential Ddevelopment density shall be that allowed in the base zone, except as provided in Section 17.28.0560 (Residential Density Bonuses for On-site Open SpaceProtection of Open Space in Residential Development) and Chapter 17.321 (Affordable Housing Requirements and Incentives). Where the base zone is designated as open space, the density shall be calculated based on the maximum density allowed under the General Plan land use designation.</u>
- C. Permitted Allowed uses of a dDevelopment pPlan shall only be those permitted allowed in the base zone, as provided in Chapters 17.21 through 17.26 (Zones, Allowed Land UseUses, and Zoning Standards), except for common area recreational facilities and similar uses. The uses may be restricted or limited by the review authority at the time of approval of the Development Plan Permit.

17.28.040 Zone Change and Development Plan Requirements

- A. A Development Plan Permit application may be submitted with a zone change application to add the –PD Combining Zone, in which case the applications shall be processed concurrently in compliance with Section 17.52.040 (Development Plan Permit) and Chapter 17.63 (Amendments and Zone Changes). The review authority shall consider the zone change and development plan applications on their own merits and may consider approval of the zone change without approving the development plan.
- B. No use shall be <u>permitted-allowed</u> on lands zoned with the –PD Combining Zone unless a Development Plan Permit is approved by the Commission or Board. All subsequent permits for building, grading, or other development approvals must be found consistent with the approved Development Plan Permit.

17.28.050 Residential Development Requirements

All residential development projects in the –PD Combining Zone shall be subject to the following:

A. Open Space. Except as provided in 17.28.050.B, below, Tthirty percent of the total site shall be dedicated toset aside for open space that provides either ais commonly

owned or publicly dedicated benefit, as defined in Subsection 17.28.060. Commonly owned open space, as defined in Article 8 (Open Space: Common) shall not include space occupied by infrastructure such as roads, parking lots, or above ground components of sewer and water treatment plants, landscaped areas required under 17.33.050.A and .C (Landscape Buffers and Parking Lot Landscaping, respectively), or area set aside for the sole use of individual residents, such as private balconies and patios. Commonly owned Open Space may include, but can be land developed or set aside for:

- 1. Recreational purposes, such as parks, ball fields, golf courses, or picnic areas;
- 2. Passive purposes, such as gathering places, <u>community gardens</u> and <u>garden</u> <u>landscaped areas</u>;
- 3. Aesthetic purposes, such as naturally scenic areas;
- 4. Protection of <u>agricultural or</u> natural resources; or
- 5. Pedestrian circulation, in compliance with Subsection D below-; or
- 6. Natural or man-made lakes, ponds and other water features, which are included in the calculation of open space, but excluded from the calculation of base units and bonus density.
- B. Exemptions and Alternatives to the Onsite Open Space Requirement. To facilitate and encourage development of higher density housing types, including those serving moderate and lower income households, exemptions and alternatives to the 30 percent onsite open space requirement are identified below.
 - 1. Exempt Projects. The following projects are exempt from the open space requirement:
 - <u>a.</u> Residential planned developments consisting of five or fewer lots or units;
 - <u>b.</u> Condominium conversions;
 - c. Projects within Community Regions or Rural Centers on existing sites three acres or less in size;
 - d. Residential Multi-Family (RM) zoned projects or the residential component of Mixed Use Developments.
 - 2. Alternatives for Improved Open Space. The common open space requirement may be reduced to 15 percent of the total site for Planned Developments in the R1 and R20K zones, where:

- a. The common open space is improved for active recreational uses, including but not limited to swimming pools, sport courts or sport fields, tot lots, clubhouse or meeting room facilities, and community gardens, or for passive recreational uses such as landscaped buffers or greenbelts; and
- b. In addition to the common open space, additional area equal to 15 percent of the total site is devoted to open space areas reserved for the exclusive use of individual residents, such as private yards and patios.
- 3. Open Space requirements for Planned Developments within Agricultural Districts. In order to conserve and promote agricultural activities and uses within the County, planned developments within Agricultural Districts may set aside open space for agricultural uses. The resulting agricultural area reserved for open space and may be used for any allowed agricultural use, include raising and grazing of animals, orchards, vineyards, community gardens and crop lands. The minimum size of the clustered residential lots in a planned development within an Agricultural District shall be not less than 20 acres.

Alternatives to the On Site Open Space Requirement. The review authority may approve one or a combination of the following in lieu of dedicating open space land on site. The total benefit shall meet or exceed the 30 percent open space project requirement calculated in acres or fractions thereof, including any portion to be dedicated on site. Procedures and examples for Paragraphs 2 through 4 can be found in Appendix E.

1. Expansion or improvement of off site recreation or park land that is located within a quarter mile radius from the project boundaries that will either:

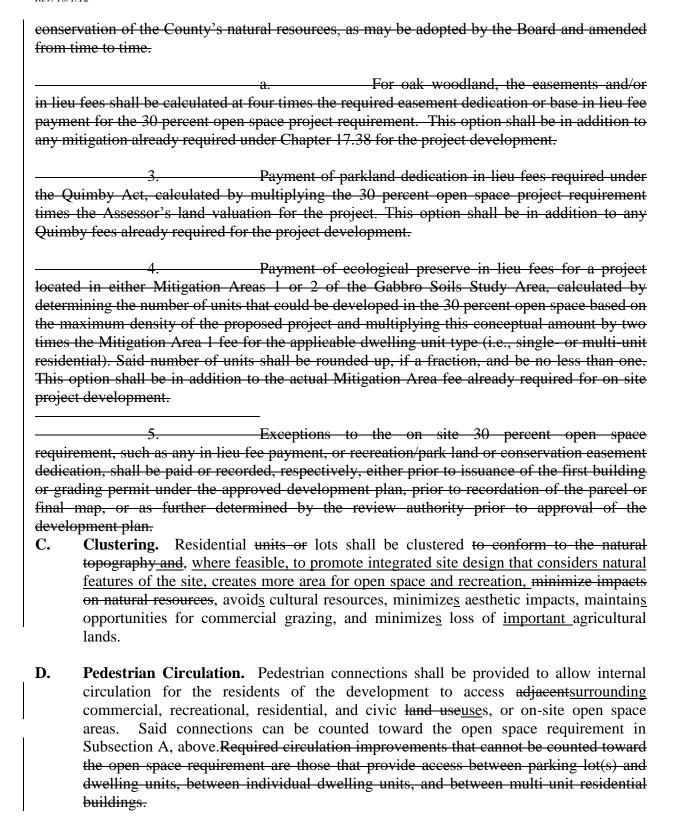
a. Equal the area of the 30 percent

b. Improve the land to a level that is acceptable to the CSD or other community organization that maintains the use and condition of said land.

Either option must be reviewed and accepted by said organization prior to approval of the development plan by the review authority. This option shall be in addition to any parkland expansion or improvements to existing parkland allowed under Paragraph 16.12.090.A.3 (Dedication – Park and Recreational Uses) as a credit against Quimby Act requirements for the project development.

2. Dedication of off site conservation easements or in lieu fee payments for oak woodland canopy or other biological and natural resources, in compliance with the Oak Woodland Conservation Ordinance (Chapter17.38), the Integrated Natural Resource Management Plan (INRMP), or other regulation or program that provides

requirement if an expansion; or



17.28.060 Residential Density Bonuses for On Site On-site Open Space Dedication

Density bonuses may be earned where <u>a new minimum of 30percent of the land area</u> within a residential development project is set aside <u>for commonly owned or publicly dedicated open space and dedicated for "public benefit"</u>, as defined in Article 8 ("Open Space: Public").

- A. The amount of bonus units earned shall be based on the amount of developable land within the open space—that is to be dedicated for public benefit. For purposes of this Section, "developable land" excludes the following:
 - 1. Lakes, rivers, and perennial streams.
- 2. Wetlands that meet the Army Corps of Engineers definition of jurisdictional wetlands.
- 3. Areas with 30 percent or steeper slopes.
 - 42. Areas encumbered by road and/or public utility-easements improvements.
- 5. Other land that cannot be developed because of regulatory limitations that would preclude structures or infrastructure
- -B. The number of base units for the project shall be based on the amount of gross acreage, excluding water bodies, and the maximum density provided by the existing or proposed zones. Base units may be based on proposed zoning if the proposed zoning is approved concurrently with the project. Where the existing or proposed zone is Open Space (OS), density calculation shall be based on the maximum density allowed by the General Plan land use designation.
- C. Calculating Total Project Density with a Density Bonus. The formula for calculating base units, bonus units, and total project density is as follows:
 - 1. Base units are calculated by subtracting the area of lakes, rivers, and perennial streams from the gross acreage and multiplying the difference by the maximum density permitted allowed in the zone(s). Where there is more than one zone, total base units shall be the sum of each zone calculation.
 - 2. Bonus units are calculated by multiplying the acreage of developable land set aside as public benefit open space by 1.5 times the density permitted allowed in its existing or proposed zone(s). Where there is more than one zone, total bonus units shall be the sum of each zone calculation. Where the existing or proposed zone is Open Space (OS), the density bonus calculation shall be based on the maximum density allowed by the General Plan land use designation.
 - 3. Fractions of base units and bonus units resulting from the calculations above shall be rounded down to the next whole number.
 - 4. Total <u>maximum</u> project density is the sum of the total base units and total density bonus units.

See Appendix D for examples of density bonus calculations.

D. Density Bonus for Affordable Housing. The open space density bonus provided under this Section is in addition to any bonus that may be applicable in compliance with Chapter 17.31 (Affordable Housing Requirements and Incentives).

17.28.070 Condominium Conversions

Condominium conversions shall meet the following requirements:

- A. Conformance with applicable building code standards;
- B. All private streets, driveways, walkways, parking areas, landscaped areas, storage areas, utilities, open space, recreational facilities, drainage facilities, and other infrastructure and improvements not dedicated to a public entity shall be maintained by the property owners and incorporated in the CC&Rs for the project;
- C. The units shall be individually metered or provisions contained in the CC&Rs to provide for a single meter billed to the property owners' association;
- D. Applications for conversion of multi-unit residential dwellings shall be reviewed by the Public Housing Authority for a determination of the impact of the project on the availability of affordable housing stock and a recommendation on options for preserving said housing stock;
- E. Multi-unit residential dwellings shall not be converted to a condominium, stock cooperative, or timeshare until the following time periods have expired:
 - 1. 10 years from the date of issuance of the certificate of occupancy for the affected building that was not income restricted; or
 - 2. 20 years from the date of issuance of the certificate of occupancy for building(s) for which density bonuses were granted in compliance with Chapter 17.321 (Affordable Housing Requirements and Incentives), or that contain any units restricted to households earning 120 percent or less of the area median family income; and
- F. Notice to the California Department of Housing and Community Development and the existing tenants shall be provided, in compliance with Government Code Section 66427.1, at least two years prior to the conversion of any affordable residential housing units which met any of the following criteria at the time of construction:
 - 1. The units were built with the aid of government funding;
 - 2. The project was granted an affordable housing density bonus in compliance with Chapter 17.321; or
 - 3. The project received other incentives based on the inclusion of affordable housing.

<u>CHAPTER 17.29 — MINERAL RESOURCE (-MR) COMBINING ZONE (-MR):</u> <u>EXPLORATION, MINING, RECLAMATION, AND PROTECTION</u>

Sections:

17.29.010	Purpose and IntentMineral Resource (– MR) Combining Zone Established
17.2 0 9.020	Definitions
17.29.030	Applicability
17.29.040	Exemptions
17.29.050	General Requirements
17.29.060	Minimum Lot Size
17.29.070	Mineral Exploration
17.29.080	Measure A Initiative Ordinance
17.29.090	Mining and Reclamation
17.29.100	Standards for Reclamation
17.29.110	Interim Management Plans
17.29.120	Annual Report Requirements

17.29.010 Purpose and IntentMineral Resource (-MR) Combining Zone Established

The County recognizes that the extraction of minerals is essential to the continued economic well-being of the County and to the needs of society, and that the reclamation of mined lands is necessary to prevent or minimize adverse effects on the environment and to protect the public health and safety. The County also recognizes that surface mining takes place in diverse areas where the geologic, topographic, climatic, biological, and social conditions are significantly different and that reclamation projects and their operational specifications may vary accordingly. The purpose and intent of this Chapter is to: This Chapter:

- A. Identifiesy those areas that are designated as Mineral Resource Zone 2 (MRZ 2xx) on the State Classification Reports, where the likely extraction of the resource through surface mining methods will be compatible with adjacent surrounding land useuses, in compliance with General Plan Policies 2.2.2.7 and 7.2.2.2;
- B. Provides standards and regulations that promote and ensure the continued availability and development of the County's important mineral resources;
- C. Provides erosion control, groundwater protection, and otherwise protection of the environment;
- D. Regulates surface mining operations as required by the State of California to ensure that mined lands are reclaimed to a usable condition that is readily adaptable for alternative land useuses; and
- E. Protects the public health, safety, and welfare from residual hazards due to surface and sub-surface mining operations.

17.29.020 Definitions

As used within this Chapter, the terms below will mean the following:

"Mined Lands" shall mean an area in which surface mining operations will be, are being, or have been conducted, including private roads appurtenant to any such area, land excavations, workings, mining waste, groundwater resources, and areas in which structures, facilities, equipment, machines, tools, or other materials or property which result from or are used in surface mining operations are located.

"Surface Mining Operations" shall mean all, or any part of, the process involved in the mining of minerals on mined lands by removing overburden and mining directly from the mineral deposits, open-pit mining of minerals naturally exposed, mining by the auger method, dredging and quarrying, or surface work incident to an underground mine.

17.29.030 Applicability

The regulations in this Chapter shall be combined with those of the base zone and shall apply to all public and private lands within the County designated as the Mineral Resource (–MR) Combining Zone on the zoning maps. All land useuses and development standards of the base zone shall apply in the combining zone except when they are incompatible with or modified by the land useuses and development standards set forth in this Chapter. Removing the –MR Combining Zone from the base zone shall be considered by the County only when specific studies similar in nature to State Classification Reports prove that a significant mineral deposit no longer exists (Policy 7.2.3.12).

17.29.040 Exemptions

The following activities are exempt from the requirements of this Chapter:

- A. Agricultural grading permitted issued by the Agriculture Department.
- B. On-site and-off site excavation and grading activities under an approved grading permit or that are exempt from the requirement for a grading permit. These exempt activities may include processing of materials generated by the grading operation, including rock crushing, stockpiling, aggregate washing, screening and drying that are an integral part of a construction project and necessary to prepare a site for development of structures, landscaping, or other land improvements, subject to all of the following conditions:
- 1. The approved construction project is consistent with the General Plan and zone requirements of the site;
- 2. All required permits for the construction, landscaping, or related land improvements have been reviewed under CEQA, if applicable, and approved by the County; and

- 3. Surplus materials shall not be exported from the site unless and until actual construction work has commenced and shall cease if it is determined that construction activities have terminated, have been indefinitely suspended, or are no longer being actively pursued.
- C. Operation of a plant site for mineral processing, including associated on site on-site structures, equipment, machines, tools, or other materials; and on site on-site stockpiling and recovery of mined materials, subject to all of the following conditions:
 - 1. The plant site is located on lands designated Industrial or Commercial in the General Plan.
 - 2. The plant site is located on lands zoned for industrial or commercial use, or on land subject to an active Conditional Use Permit for mineral processing.
 - 3. None of the minerals being processed are being extracted on site on-site.
 - 4. All reclamation work has been completed pursuant to the approved reclamation plan for any mineral extraction activities that occurred on site on-site after January 1, 1976.
- D. Emergency excavations or grading conducted by the State Department of Water Resources or the Reclamation Board for the purpose of averting, alleviating, repairing, or restoring damage to property due to imminent or recent floods, disasters, or other emergencies.
- E. Excavations or grading for the exclusive purpose of obtaining materials for road construction and maintenance for timber or forest operations with an approved timber harvest plan, if:
 - 1. The land is owned by the same person or entity, and
 - 2. The excavation is conducted adjacent to timber or forest operation roads.

This exemption is only available if slope stability and erosion are controlled in accordance with Board regulations. Upon closure of the site, the person closing the site shall implement necessary revegetation measures and post-closure uses in consultation with the State Department of Forestry and Fire Protection. This exemption does not apply to on siteon-site excavation or grading that occurs within 100 feet of a Class One watercourse or within 75 feet of a Class Two watercourse, or to excavations for materials that are or have been sold for commercial purposes.

- F. Excavations, grading, or other earthmoving activities in an oil or gas field that are integral to, and necessary for, ongoing operations for the extraction of oil or gas that comply with all of the following conditions:
 - 1. The operations are consistent with the General Plan and zone requirements of the site:

- 2. The operations are being conducted in accordance with the California Public Resources Code Division 3, Section 3000 et seq;
- 3. The earthmoving activities are within oil or gas field properties under a common owner or operator; and
- 4. No excavated materials are sold for commercial purposes.
- G. Recreational mining or prospecting, as defined in Article 8 (See "Mining").

17.29.050 General Requirements

- A. Reclamation Plan and Financial Assurances. All mining operations, as defined in Article 8 (see "Mining"), whether existing or proposed after the effective date of this ordinance, shall be subject to the provisions of this Title, along with the California Surface Mining and Reclamation Act of 1975 [California Public Resources Code Section 2710 et seq., as amended, (hereinafter referred to as "SMARA")], California Public Resources Code Section 2207 relating to annual reporting requirements, and State Mining and Geology Board regulations (hereinafter referred to as "State regulations") for surface mining and reclamation practice (California Code of Regulations, Title 14, Division 2, Section 8, Subsection 1, Section 3500 et seq.).
- **B.** Statute Incorporation by Reference. The provisions of SMARA, California Public Resources Code Section 2207, and State regulations, as may be amended from time to time, are made a part of this Chapter by reference, with the same force and effect as if the provisions therein were specifically and fully set out herein. When the provisions of this Chapter are more restrictive than correlative State provisions, this Chapter shall prevail.
- C. Vested Rights. No person who has established a vested right to conduct surface mining operations as a nonconforming use in conformance with State regulations prior to January 1, 1976, shall be required to secure a permit to mine, so long as the vested right continues and as long as no substantial changes have been made in the operation except in accordance with SMARA, State regulations, applicable State law, and this Chapter. Where a person with vested rights has continued surface mining in the same area subsequent to January 1, 1976, said person shall obtain County approval of a reclamation plan and financial assurances covering the mined lands disturbed by such subsequent surface mining. In those cases where an overlap exists (in the horizontal and/or vertical sense) between pre- and post-Act mining, the reclamation plan shall call for reclamation proportional to that disturbance caused by the mining after the effective date of January 1, 1976. All other requirements of State law and this Subsection shall apply to vested mining operations.
- **17.29.060 Minimum Lot Size.** (Setbacks and relief provisions have been moved to 17.30.030.GF)

The information required under this Section for lands within the –MR Combining Zone shall be forwarded to the State Geologist in compliance with SMARA Sections 2762-2763. The subdivision of lands within or adjoining adjacent to the –MR Combining Zone into lots less than 20 acres shall be prohibited, except when the following occurs:

- A. The applicant has submitted to the County an evaluation of the area in order to ascertain the significance of the mineral resources located on the subject property;
- B. The review authority finds that the proposed subdivision will not threaten the potential to extract minerals in the area; and
- C. The review authority shall specifically state the reasons for permitting the proposed subdivision, and how it will not adversely affect the ability to utilize the resource, including its effect on the regional market for the mineral resource.

17.29.070 Mineral Exploration

A. Exploration for economic mineral or ore deposits shall be allowed in compliance with Chapter 15.14 (Grading, Erosion, and Sediment Control Ordinance) when applicable and the permit requirements in Table 17.29.070.1 below, subject to the levels of disturbance in Subsection B.

Table 17.29.070.1

Mineral Exploration and Mining

For zone nomenclature, refer to Chapters 17.21 through 17.25.	-AAdministrative Permit required (17.52.010) CUPConditional Use Permit required (17.52.020)Use not allowed in zone				
Zones	Level A	Level B	Level C		
RM, R1, R1A, R2A, R3A, CPO, CL, CM	A	_	_		
RE, RL, AE, AP, PA, AG, FR, TPZ	A	CUP	CUP		
IL, R&D, CC, CR, CG, RFL, RFH, TC, OS	A	CUP	CUP		
I-PLIH	A	A	CUP		

- B. For the purpose of this Chapter, the levels of disturbance for mineral exploration are defined as follows:
 - 1. Level A.
 - a. Methods of geological survey, geophysical, or geochemical prospecting are used;

- b. Bore holes and trial pits not exceeding 100 cubic yards of overburden or other mineral disturbance may be created; and
- c. No explosives shall be used, and no drifting, tunneling, de-watering, or water discharge shall be allowed.

2. Level B.

- a. One thousand cubic yards or less of overburden or mineral deposits are disturbed;
- b. The operation disturbs one acre or less in any one location; and
- c. No de-watering will occur and water will not be discharged from the site as a result of the operation.

3. Level C.

- a. More than 1,000 cubic yards of overburden or mineral deposits are disturbed;
- b. The operation disturbs more than one acre in any one location; or
- c. De-watering will occur or water will be discharged from the site as a result of the operation.
- C. Level C operations are considered mining under criteria (3.a) and (3.b) above, and shall be subject to the approval of a reclamation plan under the requirements of Section 17.29.090 (Mining and Reclamation) and SMARA, as well as buffer requirements in compliance with Section 17.29.080 (Measure A Initiative Ordinance).

17.29.080 Measure A Initiative Ordinance

- A. Policy. It is the policy of the County that land useuse conflicts between rural and rural residential uses and mining uses must be minimized by the creation of adequate buffer zones between such potentially conflicting land useuses. Furthermore, it is essential to the County to preserve the rural residential and residential character of the County and that mining and exploration for mining be allowed to proceed only with adequate buffering between mining and residential uses. It is a further policy of the County that managing these conflicting land useuses will aid in deterring adverse environmental impacts, including, but not limited to, wildlife, groundwater, flora, fauna, traffic, dust, air quality, and adverse impacts on public health, safety, and welfare and will result in mutual benefit to both future mining and residential land useuses.
- **B.** Implementation. In addition to any other requirements set forth in any applicable zone, all projects for any kind of open pit mining or strip mining for purposes of exploration or extraction which require the removal of overburden in a total amount of

more than 1,000 cubic yards on any lot shall require issuance of a Conditional Use Permit. However, prior to issuing the Conditional Use Permit, in addition to any other necessary findings, the review authority shall make the finding that all boundaries of the proposed project for open pit mining or strip mining shall be greater than a linear distance of 10,000 feet from any existing residential, hospital, church, or school use, including, but not limited to, nursery or day care uses or any residential, hospital, church or school use as designated in the General Plan or any community or specific plan, or as permitted allowed by this Title. This finding shall not apply to a detached, single-unit residential dwelling located on the lot for which the Conditional Use Permit is sought.

- **C. Exception.** An exception to this Section shall be granted only under limited circumstances after a public hearing properly noticed to all land owners within 10,000 feet of the proposed project boundaries and upon findings by the review authority on the basis of substantial evidence in the record that: (1) the proposed project will not have any adverse impact on the environment or upon public health, safety, and/or welfare; and that (2) the project will not discourage residential use so designated in the General Plan or any community or specific plan or as permitted allowed by this Title within 10,000 feet of the project boundaries.
- **D.** Incorporation of These Policies into the General Plan Text and Maps. Upon passage of the ordinance codified in this Section, the County shall amend the General Plan text and maps to incorporate and conform to the provisions of this Section.
- **E.** Implementation and Consistency. Upon passage of the ordinance codified herein, the General Plan and this Title shall be interpreted so as to give effect to the provisions of this Section. The provisions of this Section shall prevail over any revisions to the General Plan and any specific plans. Any amendments to the General Plan and this Title made subsequent to the passage of the ordinance codified in this Section shall be consistent with the provisions of this Section.
- **F. Referendum.** This Section may be amended or repealed only by a majority of the voters of El Dorado County.
- **G. Severability.** If any portion of this Section is declared invalid, the remaining portions are to be considered valid. (Adopted 11/20/84)

17.29.090 Mining and Reclamation

A. Subsurface mining shall be <u>permitted_allowed_in</u> any zone subject to issuance of a Conditional Use Permit, and only after impacts to the environment and affected surface <u>land_useuses</u> have been adequately reviewed and found to be in compliance with CEQA. Of particular importance shall be the impact of the operation on surface <u>land_useuses</u>, water quantity and quality, and noise and vibration impacts associated with surface access.

- B. Surface access to subsurface mines shall only be permitted allowed in those zones which permit Levels B and C activities under Table 17.29.070.1, subject to a Conditional Use Permit.
- C. Vent and escape shafts may be <u>permitted_allowed_in</u> any zone subject to an Administrative Permit.
- D. A Conditional Use Permit for mining activities shall consider the following:
 - 1. Natural vegetation and topography for buffering;
 - 2. Central location of processing equipment and equipment storage;
 - 3. Dust control;
 - 4. Circulation and construction standards for access roads;
 - 5. Erosion control;
 - 6. Revegetation and re-establishment of natural appearing features on the site following mining activities;
 - 7. Hours of operation;
 - 8. Night lighting;
 - 9. Security fencing;
 - 10. Noise impacts on adjacent and nearby lands, and control of noise pursuant to standards adopted in the General Plan;
 - 11. Protection of water quality, sensitive wildlife habitat, and/or sensitive plant communities:
 - 12. Phased reclamation that proceeds concurrently with surface mining; and
 - 13. Ultimate land useuses.
- E. Applications for a Conditional Use Permit and/or reclamation plan for surface mining or land reclamation projects shall be made on forms provided by the Department. Said applications shall be filed in accordance with Sections 17.52.020 (Conditional Use Permit) and 17.29.100 (Standards for Reclamation). The forms for reclamation plan applications shall require, at a minimum, each of the elements required by SMARA (Sections 2772 and 2773) and State regulations, and any other requirements deemed necessary to facilitate an expeditious and fair evaluation of the proposed reclamation plan, as established at the discretion of the Director.

- F. For surface mining operations that are exempt from a Conditional Use Permit in compliance with this Chapter, the reclamation plan application shall include the following:
 - 1. All information concerning the mining operation that is required by the Director for processing the reclamation plan. All documentation for the reclamation plan shall be submitted to the County at one time.
 - 2. The person submitting the reclamation plan shall sign a statement accepting responsibility for reclaiming the mined lands in accordance with the reclamation plan. Said response shall be kept by the Department in the mining operation's permanent record. Upon sale or transfer of the operation, the new operator shall submit a signed and notarized statement of responsibility to the Department for placement in the permanent record.
- G. Within 30 days of accepting a Conditional Use Permit application as complete for a surface mining operation and/or a reclamation plan, the Department shall notify the State Department of Conservation of the filing of the application in compliance with SMARA Section 2774(d).
- H. The Director shall review the reclamation plan and financial assurance cost estimate (Subsection 17.29.100.B) within 60 days. Said review shall be limited to whether the reclamation plan and financial assurance cost estimate substantially meets the applicable requirements of SMARA (Sections 2772, 2773, and 2773.1), the State regulations (Sections 3500 through 3505, and Sections 3700 through 3713), and this Chapter. The operator shall have 60 days to submit the revised reclamation plan and financial assurance cost estimate addressing the identified deficiencies to the County for review and approval.
- I. Upon completion of the environmental review procedure and filing of all documents required by the Director, consideration of the Conditional Use Permit and\or reclamation plan for the proposed or existing surface mine shall be completed in compliance with State regulations at a public hearing pursuant to SMARA Section 2774. The Commission shall be the review authority of original jurisdiction for the Conditional Use Permit or reclamation plan, or when multiple applications such as a reclamation plan, Conditional Use Permit, and/or zone change are filed.
- J. The Conditional Use Permit application and/or reclamation plan shall be subject to review by State as follows:
 - 1. In compliance with SMARA Section 2774(d), the State Department of Conservation shall be given 30 days to review and comment on the reclamation plan and 45 days to review and comment on the financial assurance. The Commission shall evaluate written comments received, if any, from the State Department of Conservation during the comment periods.
 - 2. Whenever mining operations are proposed in the 100-year floodplain of any stream, shown as Special Flood Hazard Areas on the Flood Insurance Rate

- Maps issued by the Federal Emergency Management Agency, and within one mile, upstream or downstream, of any State highway bridge, the Department shall also notify the State Department of Transportation.
- 3. The Department shall prepare a written response describing the disposition of the major issues raised by the State for the Commission's approval. In particular, when the Commission's position is at variance with the recommendations and objections raised in the State's comments, the written response shall address, in detail, why specific comments and suggestions were not accepted. Copies of any written comments received and responses prepared by the Commission shall be promptly forwarded to the operator/applicant.
- K. Subsequent to the appropriate environmental review, the Department shall prepare a staff report with recommendations for consideration by the Commission. The Commission shall hold at least one public hearing on the Conditional Use Permit application and/or reclamation plan.
- L. Prior to rendering a decision to approve the Conditional Use Permit application and/or reclamation plan and in addition to making findings of consistency with the requirements and standards of this Title, including those under 17.52.020.C (Specific Findings for Conditional/Minor Use Permits), the Commission shall make the following findings:
 - 1. Conditional Use Permit approvals for surface mining operations shall include a finding that the project complies with the provisions of the SMARA, as amended, and the State regulations.
 - 2. For reclamation plans, the following findings shall be required:
 - a. The reclamation plan complies with SMARA Sections 2772 and 2773; and the applicable requirements of the State regulations (Sections 3500 through 3505, and Sections 3700 through 3713).
 - b. The reclamation plan restores the mined lands to a usable condition that is readily adaptable to alternative land useuses pursuant to the plan consistent with this Chapter, the General Plan, and any applicable specific plan or community plan.
 - c. The reclamation plan is not considered detrimental to the public health, safety, and welfare.
 - d. The County's written response to the State Department of Conservation has been prepared and considered by the decision-making body. Said response adequately describes the disposition of major issues raised by the Department of Conservation and where the County's position is at variance with the recommendations and objections raised by the State Department of Conservation the County's response addresses, in

Pay 10/1/2012

sufficient detail, why the recommendations and objections were not accepted.

- M. Prior to final approval of a reclamation plan or any amendments to the reclamation plan, the Commission shall certify to the State Department of Conservation that the reclamation plan complies with the applicable requirements of State law, and shall submit the plan, or amendments to the State Department of Conservation for review.
 - 1. If a Conditional Use Permit application is being processed concurrently with the reclamation plan, the Commission may also simultaneously conceptually approve the Conditional Use Permit. However, the Commission may defer action on the Conditional Use Permit until taking final action on the reclamation plan.
 - 2. If necessary to comply with permit processing deadlines, the Commission may conditionally approve the Conditional Use Permit so that it shall not become effective until cost estimates for financial assurances have been reviewed by the State Department of Conservation and final action has been taken on the reclamation plan and financial assurances by the County. The Commission shall then take action to approve, conditionally approve, or deny the Conditional Use Permit and/or reclamation plan pursuant to SMARA Section 2770(d).
- N. Time limits may be set on any Conditional Use Permit for mining operations based on a determination by the review authority that such a time limit is necessary to protect the public health and safety, and to protect the welfare of nearby property owners. Said time limit shall be set on a case-by-case basis, based on the reasonably expected life of the mine and potential conflicts with neighboring land useuses.
- O. The Department shall forward a copy of each approved Conditional Use Permit for the mining operations and/or approved reclamation plan, and a copy of the approved financial assurances to the State Department of Conservation within 30 days following the approval. By July 1 of each year, for each active or idle mining operation, the Department shall submit to the State Department of Conservation a copy of the Conditional Use Permit or reclamation plan amendments, as applicable, or a statement that there have been no changes during the previous year.
- P. Amendments to an approved reclamation plan may be submitted detailing proposed changes from the original plan. Substantial deviations from the approved reclamation plan shall not be undertaken until the amendment has been filed with, and approved by, the Commission. Minor deviations from the approved reclamation plan may be approved by the Director where a finding can be made that the minor deviation substantially conforms to the approved reclamation plan.
- Q. Each Conditional Use Permit for a mining operation shall be reviewed periodically for compliance with the requirements of the permit. The costs of said review shall be funded by the holder of the Conditional Use Permit. The time period for said review shall be set by a condition of approval, but in no case shall it exceed five years.

R. Recordation on property titles of the presence of important mineral resources within the —MR Combining Zone may be a condition of approval for any development project in the impacted area. Prior to approving a use that would otherwise be incompatible with mineral resource protection, conditions of approval may be applied to encroaching development projects to minimize potential conflicts.

17.29.100 Standards for Reclamation

- A. Compliance with Regulations. All reclamation plans shall comply with the provisions of SMARA Sections 2772 and 2773, and State regulations (Sections 3500 through 3505). Reclamation plans approved after January 15, 1993, reclamation plans for proposed new mining operations, and any substantial deviations to previously approved reclamation plans, shall also comply with the requirements for reclamation performance standards under State regulations (Sections 3700 through 3713).
 - **1. Additional Standards.** The Commission may impose additional performance standards developed either in review of individual projects, as warranted, or through the formulation and adoption of County-wide performance standards.
 - 2. Phasing. Reclamation activities shall be initiated at the earliest possible time on those portions of the mined lands that will not be subject to further disturbance. Interim reclamation may also be required for mined lands that have been disturbed and that may be disturbed again in future operations. Reclamation may be done on an annual basis, in stages compatible with continuing operations, or on completion of all excavation, removal, or fill, as approved by the County. Each phase of reclamation shall be specifically described in the reclamation plan and shall include:
 - a. The beginning and expected ending dates for each phase;
 - b. All reclamation activities required;
 - c. Criteria for measuring completion of specific reclamation activities; and
 - d. Estimated costs for completion of each phase of reclamation.
- **B.** Financial Assurances. To ensure that reclamation will proceed in accordance with the approved reclamation plan, the County shall require security, as a condition of approval, which shall be released upon satisfactory performance. The applicant may post security in the form of a surety bond, a trust fund, cash deposits, escrowed negotiable securities, or an irrevocable letter of credit from an accredited financial institution in a form and manner acceptable to the County and the State Mining and Geology Board as specified in State regulations. In reviewing the method of security, the County shall make a reasonable determination of its adequacy to perform reclamation in accordance with the surface mining operation's approved reclamation plan. Financial assurances shall be made payable to the County and the State Department of Conservation.

- 1. Compliance Required. Financial assurances will be required to ensure compliance with all elements of the approved reclamation plan, including, but not limited to, revegetation and landscaping requirements, restoration of aquatic or wildlife habitat, restoration of water bodies and water quality, slope stability and erosion and drainage control, disposal of hazardous materials, removal of structures and equipment, and other measures if necessary.
- 2. Cost Estimates. Cost estimates for the financial assurance shall be submitted to the Department for review and approval prior to the operator securing financial assurances. The Director shall forward a copy of the cost estimates, together with any documentation received supporting the amount of the cost estimates, to the State Department of Conservation for review. If the State Department of Conservation does not comment within 45 days of receipt of these estimates, it shall be assumed that the cost estimates are adequate, unless the County has reason to determine that additional costs may be incurred. The Director shall have the discretion to approve the financial assurance if it meets the requirements of this Chapter, SMARA, and State regulations.
- 3. Basis For Assurance Amount. The amount of the financial assurance shall be based upon the estimated costs of reclamation for the years or phases stipulated in the approved reclamation plan, including any maintenance of reclaimed areas as may be required, subject to adjustment for the actual amount required to reclaim lands disturbed by surface mining activities since January 1, 1976, and new lands to be disturbed by surface mining activities in the upcoming year.
 - a. Cost estimates should be prepared by a California licensed professional engineer and/or other similarly licensed and qualified professional retained by the operator and approved by the Director.
 - b. The estimated amount of the financial assurance shall be based on an analysis of physical activities necessary to implement the approved reclamation plan, the unit costs for each of these activities, the number of units of each of these activities, and the actual administrative costs.
 - c. Financial assurances to ensure compliance with revegetation, restoration of water bodies, restoration of aquatic or wildlife habitat, and any other applicable element of the approved reclamation plan shall be based upon cost estimates that include but may not be limited to labor, equipment, materials, mobilization of equipment, administration, reasonable profit by a commercial operator other than the permittee, and inspections and administration by the County and\or persons under contract by the County.
 - d. A contingency factor of ten-10 percent shall be added to the cost of financial assurances.

- **4. Abandonment of Operations.** In projecting the costs of financial assurances, it shall be assumed without prejudice or insinuation that the surface mining operation could be abandoned by the operator and, as a consequence, the County or State Department of Conservation may need to contract with a third party commercial company for reclamation of the site.
- **5. Effective Period.** The financial assurances shall remain in effect for the duration of the surface mining operation and any additional period until reclamation is completed, including any maintenance required.
- 6. Annual Adjustment. The amount of financial assurances required of a surface mining operation for any one year shall be adjusted annually to account for new lands disturbed by surface mining operations, inflation, and reclamation of lands accomplished in accordance with the approved reclamation plan. The financial assurances shall include estimates to cover reclamation for existing conditions and anticipated activities during the upcoming year, excepting that the operator may not claim credit for reclamation scheduled for completion during the coming year.
- **Revisions.** Revisions to financial assurances shall be submitted to the Director each year prior to the anniversary date for approval of the financial assurances. Said revisions shall be forwarded to the State Department of Conservation for review in accordance with this Chapter. The financial assurance shall cover the cost of existing disturbance and anticipated activities for the next calendar year, including any required interim reclamation. If revisions to the financial assurances are not required, the operator shall explain in written detail why revisions are not required.
- **C. Public Records.** Reclamation plans, reports, applications, and other documents submitted in compliance with this Chapter are public record, unless it can be demonstrated to the satisfaction of the lead agency that the release of the information, or part thereof, would reveal production, reserves, or rate of depletion, and title to protection as proprietary information. The review authority shall identify such proprietary information as a separate part of the application. Proprietary information shall be made available only to the State Department of Conservation and to persons authorized in writing by the operator.
- **D. Documents Furnished to State.** A copy of all reclamation plans, reports, applications, and other documents submitted in compliance with this Chapter shall be furnished to the State Department of Conservation by the review authority upon request.
- **E.** Succession of Interest. Whenever one operator succeeds to the interest of another in any uncompleted surface mining operation by sale, assignment, transfer, conveyance, exchange, or other means, the successor shall be bound by the provisions of the approved Conditional Use Permit and/or reclamation plan and the provisions of this Chapter.

- **F. Appeals.** Any person shall have the right to appeal to the Board an act or determination of the Department or the Commission in the exercise of the authority granted in this Section, in compliance with Section 17.52.090 (Appeals).
- G. Violations and Penalties. If the Director determines, based upon an annual inspection or otherwise confirmed by an inspection of the mining operation, that a surface mining operation is not in compliance with this Chapter, an approved Conditional Use Permit, and/or approved reclamation plan, the County shall follow the procedures set forth in SMARA Sections 2774.1 and 2774.2 concerning violations and penalties, such as administrative fines, as well as procedures for revocation of the Conditional Use Permit (Section 17.54.090), which is not preempted by SMARA.

17.29.110 Interim Management Plans

- A. Within 90 days of a surface mining operation becoming idle, the operator shall submit to the Department a proposed Interim Management Plan (IMP). The proposed IMP shall fully comply with the requirements of SMARA including, but not limited to, all Conditional Use Permit approval conditions and measures the operator will implement to maintain the site in a stable condition for public health and safety. The proposed IMP shall be submitted on forms provided by the Department, and shall be processed as an amendment to the reclamation plan. IMPs shall not be considered a project pursuant to CEQA.
- B. Financial assurances for idle operations shall be maintained as though the operation were active.
- C. Upon receipt of a complete proposed IMP, the Department shall forward the IMP to the State Department of Conservation for review. The IMP shall be submitted to the State Department of Conservation at least 30 days prior to approval by the Director.
- D. Within 60 days of receipt of the proposed IMP, or a longer period mutually agreed upon by the Director and the operator, the Director shall review and approve or deny the IMP in accordance with this Section. The operator shall have 30 days, or a longer period mutually agreed upon by the operator and the Director, to submit a revised IMP. The Director shall approve or deny the revised IMP within 60 days of receipt.
- E. The IMP may remain in effect for a period not to exceed five years, at which time the Director may renew the IMP for another period not to exceed five years, or require the surface mining operator to commence reclamation in accordance with its approved reclamation plan.
- F. The approved Conditional Use Permit shall be considered active and not subject to Subsection 17.54.060...EC (Article 5: Permit Expiration) on operations for which an IMP has been approved by the Director or submitted to the Director for review.

17.29.120 Annual Report Requirements

- A. Surface mining operators shall forward an annual surface mining report to the State Department of Conservation and to the Department on a date established by the State Department of Conservation, upon forms furnished by the State Mining and Geology Board. New mining operations shall file an initial surface mining report and any applicable filing fees with the State Department of Conservation within 30 days of permit approval, or before commencement of operations, whichever is sooner. Any applicable fees, together with a copy of the annual inspection report, shall be forwarded to the State Department of Conservation at the time of filing the annual surface mining report.
- B. The Department shall arrange for an inspection of a surface mining operation within six months of receipt of the annual report to determine whether the surface mining operation is in compliance with the approved Conditional Use Permit conditions and/or reclamation plan, approved financial assurances, and State regulations. In no event shall less than one inspection be conducted in any calendar year. Said inspections may be made by a State-registered geologist, State-registered civil engineer, State-licensed landscape architect, or State-registered forester, who is experienced in land reclamation and who has not been employed by the mining operation in any capacity during the previous 12 months, or by other qualified specialists, as selected by the Director. All inspections shall be conducted using a form approved and provided by the State Mining and Geology Board.
 - 1. The Department shall notify the State Department of Conservation within 30 days of completion of the inspection that said inspection has been conducted and shall forward a copy of said inspection notice and any supporting documentation to the mining operator.
 - 2. The operator shall be solely responsible for the reasonable cost of such inspection, including the cost of persons under contract to the County to perform such inspections.
 - 3. Failure by the operator to allow such required inspections by the Department or other responsible County agency shall constitute grounds for revocation of the Conditional Use Permit or termination of the vested mining activity.